

#### Top Taxpayers for Tax Year 2012 For Tax District CITY OF COBURG

Rank	Party Number	TaxPayer Name	# of Parcels	Tax Amount	Assessed Amt	Market Amt
1	1263924	4710 LLC	4	534,610.26	38,081,180	38,081,180
2	1158345	SCHOELLHORN ENTERPRISES INC	4	110,177.82	7,486,276	8,502,320
3	1317494	GEORGIA 01 LLC	2	58,956.50	4,161,332	4,653,823
4	1284376	COBURG 5 LLC	6	52,596.24	3,464,382	7,669,590
5	1114725	MBM GROUP LLC	11	49,759.29	3,278,287	6,837,310
6	1415181	MONACO RV LLC	1	48,909.99	3,483,940	3,483,940
7	1259581	PAUL D WILLIAMS LLC	4	37,399.19	2,463,391	5,824,451
8	1181338	TRIAD MACHINERY INC	3	34,507.97	2,338,431	4,164,111
9	1441729	MT VERNON SEAFOODS LLC	8	32,158.45	2,118,197	5,722,279
10	1428536	PACIFIC DETROIT REALTY LLC	1	25,647.00	1,689,303	2,964,342

The software application we use to process property tax information in Lane County, Ascend, assigns party numbers to each individual listed on an account. When new records are entered or current records are updated, the system checks for an exact match on the name. If an exact match is found, the same party number is assigned. If no exact match is found, a new party number is assigned.





### Top Taxpayers for Tax Year 2012 For Tax District CITY OF COTTAGE GROVE

Rank	Party Number	TaxPayer Name	# of Parcels	Tax Amount	Assessed Amt	Market Amt
1	1236746	WAL-MART REAL ESTATE BUSINESS TRUST	1	108,255.86	6,340,355	9,141,488
2	1271845	VILLAGE GREEN RESORT LLC	3	92,620.34	5,525,855	6,492,208
3	1224783	SPRING INVESTMENTS LLC	1	90,871.30	5,322,172	7,657,073
4	1155475	SAFEWAY INC STORE #1458	3	83,596.03	4,896,072	6,466,115
5	1335641	SUNRISE RIDGE LLC	53	77,190.10	4,637,574	4,783,967
6	1410565	GREGORY A FALK LLC	1	68,221.65	3,995,622	6,724,550
7	1110613	MAGNOLIA GARDENS ASSISTED	1	62,206.22	3,643,309	4,310,421
8	1192561	WHITTAKER-NORTHWEST PARTNERS	4	55,896.97	3,273,787	4,509,798
9	1093093	K & M HOLDINGS LLC	1	55,667.12	3,260,325	5,727,885
10	1424779	GANN FAMILY VENTURES LLC	1	52,060.35	3,049,083	4,930,613

The software application we use to process property tax information in Lane County, Ascend, assigns party numbers to each individual listed on an account. When new records are entered or current records are updated, the system checks for an exact match on the name. If an exact match is found, the same party number is assigned. If no exact match is found, a new party number is assigned.



### Top Taxpayers for Tax Year 2012 For Tax District CITY OF CRESWELL

Rank	Party Number	TaxPayer Name	# of Parcels	Tax Amount	Assessed Amt	Market Amt
1	1334690	PLISKA INVESTMENTS LLC	28	95,393.67	6,384,491	9,293,285
2	1262906	VALLEY DEVELOPMENT LLC	47	50,871.52	3,392,564	4,126,917
3	1423392	CENTURYLINK	1	50,704.10	3,494,400	3,494,400
4	1224388	MALK LLC	4	36,874.16	2,459,097	5,147,484
5	1316983	SAFARI ENTERPRISES INC	2	35,750.66	2,384,172	4,661,835
6	1302420	CRESWELL VENTURES LLC	1	32,158.80	2,144,635	2,820,613
7	1230093	HAMMER BROTHERS LLC	3	30,474.65	2,032,321	2,547,349
8	1411819	CHARTER COMMUNICATIONS	1	29,720.09	1,982,000	3,120,868
9	1338850	KOGAP ENTERPRISES INC	1	29,575.75	1,984,453	2,140,679
10	1112269	MARQUESS PROPERTIES LTD	6	29,123.44	1,942,211	4,034,205

The software application we use to process property tax information in Lane County, Ascend, assigns party numbers to each individual listed on an account. When new records are entered or current records are updated, the system checks for an exact match on the name. If an exact match is found, the same party number is assigned. If no exact match is found, a new party number is assigned.



#### Top Taxpayers for Tax Year 2012 For Tax District CITY OF DUNES

Rank	Party Number	TaxPayer Name	# of Parcels	Tax Amount	Assessed Amt	Market Amt
1	1030269	CENTRAL LINCOLN PUD	1	12,936.85	1,312,000	1,312,000
2	1205213	BANG CHARLES H JR & SALLY K	3	12,066.12	1,228,372	1,228,372
3	1111959	MARINESI SANTO S TE	5	9,153.79	919,471	1,909,567
4	1430104	MANN RONALD G	22	9,062.80	903,673	1,155,967
5	1341457	MIRVIS JOSEPH G	16	9,056.09	882,219	1,339,280
6	1337629	SAUTER & ASSOCIATES INC	10	8,984.75	965,274	1,011,500
7	1040519	CUMMINGS WILLIAM C & C J	1	8,976.16	910,324	910,324
8	1304738	POTTER GERALD GORDON	1	8,972.32	901,153	948,743
9	1087433	JACKSON DAVID W & KAREN S	6	8,309.63	784,909	953,805
10	1403983	RASE DON E	6	7,799.26	807,843	1,425,443

The software application we use to process property tax information in Lane County, Ascend, assigns party numbers to each individual listed on an account. When new records are entered or current records are updated, the system checks for an exact match on the name. If an exact match is found, the same party number is assigned. If no exact match is found, a new party number is assigned.



## Top Taxpayers for Tax Year 2012 For Tax District CITY OF EUGENE

Rank	Party Number	TaxPayer Name	# of Parcels	Tax Amount	Assessed Amt	Market Amt
1	1411830	COMCAST CORPORATION	1	1,947,384.46	108,224,100	160,587,967
2	1359672	VALLEY RIVER CENTER	13	1,731,105.75	106,139,760	124,700,886
3	1400194	VERIZON COMMUNICATIONS	5	950,952.92	58,079,900	58,079,900
4	1437642	SHEPARD INVESTMENT GROUP LLC	82	927,913.83	53,042,029	76,903,308
5	1230342	MCKAY INVESTMENT COMPANY LLC	7	906,498.93	52,682,812	80,490,771
6	1440999	REAL PROPERTY INVESTORS LLC	6	676,634.65	42,152,726	44,031,511
7	1312855	CHASE VILLAGE LLC	3	637,497.39	35,428,331	52,591,189
8	1122943	MOLECULAR PROBES INC	9	611,875.12	37,723,795	39,372,275
9	1423392	CENTURYLINK	6	606,648.19	37,855,400	37,855,400
10	1130492	NORTHWEST NATURAL GAS CO	8	493,945.90	30,699,400	30,699,400

The software application we use to process property tax information in Lane County, Ascend, assigns party numbers to each individual listed on an account. When new records are entered or current records are updated, the system checks for an exact match on the name. If an exact match is found, the same party number is assigned. If no exact match is found, a new party number is assigned.



# LAUTHY COUNTY OF THE PROPERTY OF THE PROPERTY

### Top Taxpayers for Tax Year 2012 For Tax District CITY OF FLORENCE

Rank	Party Number	TaxPayer Name	# of Parcels	Tax Amount	Assessed Amt	Market Amt
1	1225849	FRED MEYER STORES INC	1	101,226.60	7,653,954	11,511,284
2	1395935	SPRUCE PARTNERS LLC	16	89,079.53	6,735,486	8,965,476
3	1030269	CENTRAL LINCOLN PUD	9	88,123.33	6,838,000	6,838,000
4	1408114	COLUMBIA STATE BANK	110	62,684.68	5,000,056	5,670,027
5	1411819	CHARTER COMMUNICATIONS	1	62,106.48	4,696,000	7,394,348
6	1416797	ON PAR PROPERTIES LLC	78	61,781.99	4,946,086	7,918,008
7	1155476	SAFEWAY INC STORE #363	1	56,939.45	4,305,310	8,005,667
8	1134039	OREGON PACIFIC BANKING CO	4	54,053.34	4,087,085	5,286,494
9	1404193	CUDDEBACK CO	2	46,442.70	3,521,280	3,717,122
10	1278075	FRED MEYER STORES INC	1	37,907.16	2,946,213	2,946,213

The software application we use to process property tax information in Lane County, Ascend, assigns party numbers to each individual listed on an account. When new records are entered or current records are updated, the system checks for an exact match on the name. If an exact match is found, the same party number is assigned. If no exact match is found, a new party number is assigned.



### Top Taxpayers for Tax Year 2012 For Tax District CITY OF JUNCTION CITY

Rank	Party Number	TaxPayer Name	# of Parcels	Tax Amount	Assessed Amt	Market Amt
1	1427463	LEE RONALD E	5	106,851.43	7,233,581	7,983,967
2	1224271	MID-VALLEY PROPERTIES OF OREGON LLC	1	89,305.19	5,887,465	9,525,036
3	1437432	COUNTRY COACH PROPERTIES LLC	1	72,534.14	3,595,961	3,969,131
4	1402526	LEE ROBERT B	11	69,072.02	4,645,112	4,830,820
5	1405018	LSREF GOLDEN PROPERTY 14 (OR) II LLC	1	57,080.80	3,791,386	4,010,825
6	1155477	SAFEWAY INC STORE #386	2	55,448.94	3,655,484	5,096,801
7	1002557	ACTA LIMITED PARTNERSHIP	5	43,508.88	2,853,214	5,027,186
8	1261541	CITIZENS BANK	14	38,548.35	2,541,309	4,853,717
9	1390598	ALDER EMILY C	3	36,890.94	2,444,273	3,451,207
10	1044705	DEL CORPORATION	3	31,723.90	2,142,538	2,555,385

The software application we use to process property tax information in Lane County, Ascend, assigns party numbers to each individual listed on an account. When new records are entered or current records are updated, the system checks for an exact match on the name. If an exact match is found, the same party number is assigned. If no exact match is found, a new party number is assigned.



#### LANE COUNTY

#### Top Taxpayers for Tax Year 2012 For Tax District CITY OF LOWELL

Rank	Party Number	TaxPayer Name	# of Parcels	Tax Amount	Assessed Amt	Market Amt
1	1182000	TU-MAC INC	1	31,898.38	2,775,220	2,775,220
2	1108464	LOWELL INDUSTRIAL DEVELOPMENT	3	15,488.54	1,345,217	1,350,538
3	1404693	C & S DEVELOPMENTS INC	22	8,326.56	686,973	851,998
4	1317880	GEORGE WILLIAM D & RUTH M	4	6,483.90	523,859	740,684
5	1024560	BUELL GARY A & DONNA E	4	5,884.30	480,487	582,393
6	1169182	ST VINCENT DE PAUL SOCIETY OF LANE CO	15	5,784.13	467,322	572,357
7	1423392	CENTURYLINK	2	5,189.55	451,500	451,500

The software application we use to process property tax information in Lane County, Ascend, assigns party numbers to each individual listed on an account. When new records are entered or current records are updated, the system checks for an exact match on the name. If an exact match is found, the same party number is assigned. If no exact match is found, a new party number is assigned.



#### Top Taxpayers for Tax Year 2012 For Tax District CITY OF OAKRIDGE

Rank	Party Number	TaxPayer Name	# of Parcels	Tax Amount	Assessed Amt	Market Amt
1	1259170	CASEY & CASEY LLC	61	36,154.45	2,199,525	2,282,035
2	1147129	RAY'S FOOD PLACE	6	26,522.36	1,637,691	2,207,131
3	1387378	LETAP LLC	3	21,144.13	1,289,959	1,732,426
4	1377866	TWO J'S DEVELOPMENT CO	34	18,175.36	1,114,156	1,118,131
5	1183127	UNION PACIFIC RAILROAD CO	6	16,174.56	987,000	1,347,128
6	1423392	CENTURYLINK	3	13,083.11	832,100	832,100
7	1135140	OWEN WILLIAM W JR	8	11,147.32	702,190	723,542
8	1189643	WEDDLE JOHN H & VERA G	6	11,049.07	678,806	1,013,665
9	1323165	STAUB BROTHERS LLC	2	10,503.44	640,938	1,304,125
10	1388029	RICHARDSON ROBERT L & JUDITH J	3	9,927.94	605,820	880,404

The software application we use to process property tax information in Lane County, Ascend, assigns party numbers to each individual listed on an account. When new records are entered or current records are updated, the system checks for an exact match on the name. If an exact match is found, the same party number is assigned. If no exact match is found, a new party number is assigned.





### Top Taxpayers for Tax Year 2012 For Tax District CITY OF SPRINGFIELD

Rank	Party Number	TaxPayer Name	# of Parcels	Tax Amount	Assessed Amt	Market Amt
1	1400229	IP EAT THREE LLC	20	3,769,822.71	225,895,755	227,279,211
2	1175003	SYMANTEC CORPORATION	3	1,497,535.30	86,747,813	88,111,987
3	1063845	GATEWAY MALL PARTNERS	5	1,083,423.79	63,219,398	87,047,019
4	1138124	PEACEHEALTH	25	630,283.64	370,042,294	689,939,471
5	1365794	UNITED STATES BAKERY	11	613,458.58	38,348,208	38,993,018
6	1411830	COMCAST CORPORATION	2	609,544.95	35,556,700	52,760,690
7	1368105	ROSBORO LLC	3	456,528.18	27,360,281	27,360,281
8	1437642	SHEPARD INVESTMENT GROUP LLC	141	455,863.83	27,035,788	35,411,473
9	1391914	RC SPRINGFIELD 2007 LLC	1	455,511.38	24,134,204	43,122,506
10	1346547	SYMANTEC CORPORATION	1	453,924.52	24,378,119	31,255,692

The software application we use to process property tax information in Lane County, Ascend, assigns party numbers to each individual listed on an account. When new records are entered or current records are updated, the system checks for an exact match on the name. If an exact match is found, the same party number is assigned. If no exact match is found, a new party number is assigned.



#### Top Taxpayers for Tax Year 2012 For Tax District CITY OF VENETA

Rank	Party Number	TaxPayer Name	# of Parcels	Tax Amount	Assessed Amt	Market Amt
1	1358980	DUBLIN INVESTMENTS LLC	2	134,975.09	7,597,040	7,767,869
2	1382259	ATR LAND LLC	34	94,112.27	5,210,212	8,548,699
3	1334741	SHALIMAR MOBILE HOME PARK LLC	2	39,968.52	2,182,951	3,547,121
4	1433067	HOLTE ARDIS	2	33,553.28	1,839,519	2,275,039
5	1328239	TIMBERLINE PROPERTY INVESTMENTS LLC	6	33,343.82	1,821,131	2,178,848
6	1301093	HAMMER-VENETA LLC	1	31,551.87	1,723,261	3,362,757
7	1403286	HAYDEN HOMES LLC	14	26,226.62	1,438,325	2,506,075
8	1353855	HOLTE ARDIS L	2	25,347.76	1,398,353	1,478,834
9	1423392	CENTURYLINK	4	24,493.11	1,395,900	1,395,900
10	1053068	EMERALD PUD	4	24,046.88	1,371,000	1,371,000

The software application we use to process property tax information in Lane County, Ascend, assigns party numbers to each individual listed on an account. When new records are entered or current records are updated, the system checks for an exact match on the name. If an exact match is found, the same party number is assigned. If no exact match is found, a new party number is assigned.



### Top Taxpayers for Tax Year 2012 For Tax District ALSEA SCHOOL DISTRICT 7J

Rank	Party Number	TaxPayer Name	# of Parcels	Tax Amount	Assessed Amt	Market Amt
1	1253045	WEYERHAEUSER COMPANY	10	4,994.98	737,071	1,187,358
2	1344588	TROY A & BETTY A GORDON REVOC LIV TRUST	1	1,732.20	245,831	299,873
3	1325028	OLSEN JANET A	1	1,361.86	178,505	273,064
4	1429845	LOBSTER VALLEY RESOURCES LLC	2	642.71	74,419	119,776
5	1312583	PANGAEA PACIFIC TIMBERLANDS LLC	3	591.82	54,064	239,777
6	1078253	HENDRIX ENTERPRISES	1	532.34	67,321	108,453
7	1372019	HENDRIX RAYMOND K & PATRICIA M	1	474.81	57,579	98,052
8	1299641	AM FM OF SAN DIEGO INC	3	466.38	72,975	72,975
9	1132722	OLSEN RICHARD L & JANET A	1	235.89	35,972	35,972
10	1289346	GORDON TROY A & BETTY A	3	224.41	32,180	32,180

The software application we use to process property tax information in Lane County, Ascend, assigns party numbers to each individual listed on an account. When new records are entered or current records are updated, the system checks for an exact match on the name. If an exact match is found, the same party number is assigned. If no exact match is found, a new party number is assigned.



### Top Taxpayers for Tax Year 2012 For Tax District BETHEL SCHOOL DISTRICT 52

Rank	Party Number	TaxPayer Name	# of Parcels	Tax Amount	Assessed Amt	Market Amt
1	1400194	VERIZON COMMUNICATIONS	3	844,545.15	51,464,300	51,464,300
2	1404462	WEYERHAEUSER NR COMPANY	10	343,386.80	20,841,290	22,882,879
3	1160801	SFPP LP	19	313,426.36	29,157,432	29,751,168
4	1389696	HERON MEADOWS APARTMENTS NW LLC	1	295,187.70	17,615,364	27,827,774
5	1437642	SHEPARD INVESTMENT GROUP LLC	52	288,563.65	17,292,494	22,864,707
6	1382357	DATALOGIC SCANNING INC	6	277,043.26	16,868,594	16,934,440
7	1175319	TAFT GROUP I INC	2	245,219.92	14,635,628	20,871,131
8	1160295	SENECA SAWMILL CO	12	244,353.34	22,995,533	23,889,072
9	1390150	FLAKEBOARD AMERICA LTD	4	235,628.86	14,348,330	14,455,287
10	1119877	METROPOLITAN LIFE INS CO	3	215,291.27	12,920,158	25,683,891

The software application we use to process property tax information in Lane County, Ascend, assigns party numbers to each individual listed on an account. When new records are entered or current records are updated, the system checks for an exact match on the name. If an exact match is found, the same party number is assigned. If no exact match is found, a new party number is assigned.



### Top Taxpayers for Tax Year 2012 For Tax District BLACHLY SCHOOL DISTRICT 90

Rank	Party Number	TaxPayer Name	# of Parcels	Tax Amount	Assessed Amt	Market Amt
1	1253045	WEYERHAEUSER COMPANY	99	39,051.18	4,997,025	9,419,144
2	1434484	GEE DANIEL & HAPS-GEE MAYA	5	24,821.60	2,351,626	3,119,871
3	1141439	PIONEER TELEPHONE COOP	6	8,320.03	895,900	895,900
4	1441006	CROY JEFFREY F	3	5,110.66	290,651	338,222
5	1153204	ROSBORO LUMBER COMPANY LLC	6	4,334.82	560,945	904,703
6	1425799	EAGLE COVE PROPERTIES LLC	7	4,000.14	431,250	567,794
7	1435683	KLEMP JOINT TRUST	12	3,636.98	356,839	982,588
8	1249270	MCVAY HAZEL A TE	9	3,431.71	314,425	1,489,823
9	1351423	GEE DANIEL T	2	3,286.79	307,530	492,847
10	1090371	JOHNSON DAVID ALAN & JANET M	1	3,245.78	322,570	335,697

The software application we use to process property tax information in Lane County, Ascend, assigns party numbers to each individual listed on an account. When new records are entered or current records are updated, the system checks for an exact match on the name. If an exact match is found, the same party number is assigned. If no exact match is found, a new party number is assigned.



#### Top Taxpayers for Tax Year 2012 For Tax District CRESWELL SCHOOL DISTRICT 40

Rank	Party Number	TaxPayer Name	# of Parcels	Tax Amount	Assessed Amt	Market Amt
1	1334690	PLISKA INVESTMENTS LLC	28	95,393.67	6,384,491	9,293,285
2	1423392	CENTURYLINK	6	85,138.22	6,404,000	6,404,000
3	1053068	EMERALD PUD	4	62,638.45	5,121,000	5,121,000
4	1262906	VALLEY DEVELOPMENT LLC	47	50,871.52	3,392,564	4,126,917
5	1130492	NORTHWEST NATURAL GAS CO	5	48,099.60	3,740,500	3,740,500
6	1130507	NORTHWEST PIPELINE CORP	3	44,747.15	3,482,300	3,482,300
7	1135628	PACIFICORP (PP&L)	6	42,597.82	3,497,000	3,497,000
8	1224388	MALK LLC	4	36,874.16	2,459,097	5,147,484
9	1060094	FOSTER FOODS OF OREGON INC	5	36,127.50	3,041,250	3,152,290
10	1316983	SAFARI ENTERPRISES INC	2	35,750.66	2,384,172	4,661,835

The software application we use to process property tax information in Lane County, Ascend, assigns party numbers to each individual listed on an account. When new records are entered or current records are updated, the system checks for an exact match on the name. If an exact match is found, the same party number is assigned. If no exact match is found, a new party number is assigned.



### Top Taxpayers for Tax Year 2012 For Tax District CROW-APPLEGATE-LORANE SCHOOL DISTRICT 66

Rank	Party Number	TaxPayer Name	# of Parcels	Tax Amount	Assessed Amt	Market Amt
1	1440461	OXBOW TIMBER I LLC	194	143,705.32	15,823,645	27,345,101
2	1245202	KING ESTATE WINERY LIMITED PRTSHP 99%	9	111,496.16	15,678,679	18,330,607
3	1253045	WEYERHAEUSER COMPANY	76	51,902.99	5,732,458	10,676,610
4	1359343	VAUGHN LAND LLC	3	43,462.80	5,039,386	5,046,233
5	1053068	EMERALD PUD	5	17,346.82	1,948,000	1,948,000
6	1021858	BRIGGS HILL INVESTMENTS INC	2	14,184.19	1,579,504	1,693,120
7	1261335	KING ESTATE WINERY LP	2	13,827.39	2,026,307	2,026,307
8	1095676	KESTER LINDE G TE & SHARON K TE	6	10,861.69	1,155,433	3,016,036
9	1314712	PLUM CREEK TIMBERLANDS LP	15	10,141.56	1,124,044	1,817,369
10	1095679	KESTER LINDE TE	4	9,005.54	930,706	1,217,037

The software application we use to process property tax information in Lane County, Ascend, assigns party numbers to each individual listed on an account. When new records are entered or current records are updated, the system checks for an exact match on the name. If an exact match is found, the same party number is assigned. If no exact match is found, a new party number is assigned.



## Top Taxpayers for Tax Year 2012 For Tax District EUGENE SCHOOL DISTRICT 4J

Rank	Party Number	TaxPayer Name	# of Parcels	Tax Amount	Assessed Amt	Market Amt
1	1411830	COMCAST CORPORATION	2	1,947,497.63	108,234,000	160,602,657
2	1359672	VALLEY RIVER CENTER	13	1,731,105.75	106,139,760	124,700,886
3	1175003	SYMANTEC CORPORATION	3	1,497,535.30	86,747,813	88,111,987
4	1138124	PEACEHEALTH	40	1,008,516.22	539,122,898	923,446,742
5	1230342	MCKAY INVESTMENT COMPANY LLC	7	906,498.93	52,682,812	80,490,771
6	1437642	SHEPARD INVESTMENT GROUP LLC	47	680,179.59	38,592,784	57,899,490
7	1440999	REAL PROPERTY INVESTORS LLC	6	676,634.65	42,152,726	44,031,511
8	1423392	CENTURYLINK	37	676,036.45	43,678,300	43,678,300
9	1312855	CHASE VILLAGE LLC	3	637,497.39	35,428,331	52,591,189
10	1365794	UNITED STATES BAKERY	11	613,458.58	38,348,208	38,993,018

The software application we use to process property tax information in Lane County, Ascend, assigns party numbers to each individual listed on an account. When new records are entered or current records are updated, the system checks for an exact match on the name. If an exact match is found, the same party number is assigned. If no exact match is found, a new party number is assigned.



### Top Taxpayers for Tax Year 2012 For Tax District FERN RIDGE SCHOOL DISTRICT 28J

Rank	Party Number	TaxPayer Name	# of Parcels	Tax Amount	Assessed Amt	Market Amt
1	1358980	DUBLIN INVESTMENTS LLC	2	134,975.09	7,597,040	7,767,869
2	1440461	OXBOW TIMBER I LLC	122	107,562.87	10,581,144	17,678,919
3	1382259	ATR LAND LLC	35	95,168.70	5,298,172	8,747,592
4	1435198	SENECA NOTI LLC	17	88,443.60	7,777,629	8,219,782
5	1053068	EMERALD PUD	9	79,855.86	6,312,000	6,312,000
6	1334741	SHALIMAR MOBILE HOME PARK LLC	2	39,968.52	2,182,951	3,547,121
7	1057190	FERN RIDGE SHORES LLC	3	35,641.44	2,986,604	4,299,218
8	1433067	HOLTE ARDIS	2	33,553.28	1,839,519	2,275,039
9	1328239	TIMBERLINE PROPERTY INVESTMENTS LLC	6	33,343.82	1,821,131	2,178,848
10	1301093	HAMMER-VENETA LLC	1	31,551.87	1,723,261	3,362,757

The software application we use to process property tax information in Lane County, Ascend, assigns party numbers to each individual listed on an account. When new records are entered or current records are updated, the system checks for an exact match on the name. If an exact match is found, the same party number is assigned. If no exact match is found, a new party number is assigned.



## Top Taxpayers for Tax Year 2012 For Tax District HARRISBURG SCHOOL DISTRICT 7

Rank	Party Number	TaxPayer Name	# of Parcels	Tax Amount	Assessed Amt	Market Amt
1	1053068	EMERALD PUD	3	27,645.37	2,825,000	2,825,000
2	1130507	NORTHWEST PIPELINE CORP	1	16,386.17	1,689,400	1,689,400
3	1076640	HAYWORTH FAMILY LTD PTRSHP	9	15,928.32	1,549,686	4,272,112
4	1439742	FEATHERLAND FARMS INC	2	11,853.69	1,154,397	1,496,312
5	1110628	MAGNUSON NORMAN D & DEBRA K	1	6,939.91	715,499	715,499
6	1199750	ZELLNER GEO & EMILY K	1	5,603.55	552,523	799,760
7	1314644	DETERING WALLACE GLEN	9	5,553.54	515,873	1,597,101
8	1298019	HESCOCK KYLE V & LISA B	1	5,411.20	526,276	620,607
9	1379571	CLARK JANET K	2	5,394.25	499,958	719,101
10	1076642	HAYWORTH FARMS INC	4	4,956.08	482,174	1,670,604

The software application we use to process property tax information in Lane County, Ascend, assigns party numbers to each individual listed on an account. When new records are entered or current records are updated, the system checks for an exact match on the name. If an exact match is found, the same party number is assigned. If no exact match is found, a new party number is assigned.



### Top Taxpayers for Tax Year 2012 For Tax District JUNCTION CITY SCHOOL DISTRICT 69

Rank	Party Number	TaxPayer Name	# of Parcels	Tax Amount	Assessed Amt	Market Amt
1	1053068	EMERALD PUD	16	114,231.54	12,357,000	12,357,000
2	1427463	LEE RONALD E	5	106,851.43	7,233,581	7,983,967
3	1224271	MID-VALLEY PROPERTIES OF OREGON LLC	1	89,305.19	5,887,465	9,525,036
4	1437432	COUNTRY COACH PROPERTIES LLC	1	72,534.14	3,595,961	3,969,131
5	1402526	LEE ROBERT B	11	69,072.02	4,645,112	4,830,820
6	1130492	NORTHWEST NATURAL GAS CO	20	63,790.77	6,125,300	6,125,300
7	1405018	LSREF GOLDEN PROPERTY 14 (OR) II LLC	1	57,080.80	3,791,386	4,010,825
8	1155477	SAFEWAY INC STORE #386	2	55,448.94	3,655,484	5,096,801
9	1002557	ACTA LIMITED PARTNERSHIP	6	45,438.54	3,059,012	5,270,342
10	1411830	COMCAST CORPORATION	2	45,147.56	4,028,500	5,977,676

The software application we use to process property tax information in Lane County, Ascend, assigns party numbers to each individual listed on an account. When new records are entered or current records are updated, the system checks for an exact match on the name. If an exact match is found, the same party number is assigned. If no exact match is found, a new party number is assigned.



## Top Taxpayers for Tax Year 2012 For Tax District LANE COMMUNITY COLLEGE

Rank	Party Number	TaxPayer Name	# of Parcels	Tax Amount	Assessed Amt	Market Amt
1	1400229	IP EAT THREE LLC	23	3,770,391.30	225,962,099	227,423,714
2	1411830	COMCAST CORPORATION	8	2,602,778.51	147,874,300	219,422,783
3	1359672	VALLEY RIVER CENTER	13	1,731,105.75	106,139,760	124,700,886
4	1175003	SYMANTEC CORPORATION	3	1,497,535.30	86,747,813	88,111,987
5	1437642	SHEPARD INVESTMENT GROUP LLC	247	1,439,540.14	84,305,700	118,507,742
6	1130492	NORTHWEST NATURAL GAS CO	100	1,208,502.66	90,592,000	90,592,000
7	1423392	CENTURYLINK	183	1,177,825.84	79,190,700	79,190,700
8	1400194	VERIZON COMMUNICATIONS	53	1,114,787.23	72,462,800	72,462,800
9	1063845	GATEWAY MALL PARTNERS	5	1,083,423.79	63,219,398	87,047,019
10	1253045	WEYERHAEUSER COMPANY	1482	1,057,617.07	125,090,294	223,152,412

The software application we use to process property tax information in Lane County, Ascend, assigns party numbers to each individual listed on an account. When new records are entered or current records are updated, the system checks for an exact match on the name. If an exact match is found, the same party number is assigned. If no exact match is found, a new party number is assigned.



### Top Taxpayers for Tax Year 2012 For Tax District LANE EDUCATION SERVICE DISTRICT

Rank	Party Number	TaxPayer Name	# of Parcels	Tax Amount	Assessed Amt	Market Amt
1	1400229	IP EAT THREE LLC	23	3,770,391.30	225,962,099	227,423,714
2	1411830	COMCAST CORPORATION	8	2,602,778.51	147,874,300	219,422,783
3	1359672	VALLEY RIVER CENTER	13	1,731,105.75	106,139,760	124,700,886
4	1175003	SYMANTEC CORPORATION	3	1,497,535.30	86,747,813	88,111,987
5	1437642	SHEPARD INVESTMENT GROUP LLC	247	1,439,540.14	84,305,700	118,507,742
6	1130492	NORTHWEST NATURAL GAS CO	100	1,208,502.66	90,592,000	90,592,000
7	1423392	CENTURYLINK	178	1,177,618.34	79,168,100	79,168,100
8	1400194	VERIZON COMMUNICATIONS	53	1,114,787.23	72,462,800	72,462,800
9	1063845	GATEWAY MALL PARTNERS	5	1,083,423.79	63,219,398	87,047,019
10	1253045	WEYERHAEUSER COMPANY	1482	1,057,617.07	125,090,294	223,152,412

The software application we use to process property tax information in Lane County, Ascend, assigns party numbers to each individual listed on an account. When new records are entered or current records are updated, the system checks for an exact match on the name. If an exact match is found, the same party number is assigned. If no exact match is found, a new party number is assigned.



# LANE COUNTY OFFICE ON THE PROPERTY OF THE PROP

### Top Taxpayers for Tax Year 2012 For Tax District LINCOLN COUNTY SCHOOL DISTRICT 143

Rank	Party Number	TaxPayer Name	# of Parcels	Tax Amount	Assessed Amt	Market Amt
1	1364754	SEA PERCH RV RESORT LLC	41	8,613.67	1,189,350	1,276,879
2	1112516	MARSHALL MELITA E	1	7,546.32	1,015,679	1,220,377
3	1360745	ESSOE GABOR & KELLEY	1	6,576.99	893,641	917,792
4	1416620	RAVAN KIP D & TERRI L	1	5,252.17	704,169	864,891
5	1101127	LAMPHEAR WILLIAM J & P J	1	5,041.32	695,765	695,765
6	1030269	CENTRAL LINCOLN PUD	2	4,883.79	683,000	683,000
7	1380579	BUCK DAVID F	1	4,883.28	654,079	781,748
8	1342565	NIAMY LLC	2	4,860.26	651,636	719,260
9	1095591	KESEY JOE H & SUSAN L	1	4,607.90	635,152	635,152
10	1153414	ROSEBURG RESOURCES CO	4	4,547.87	617,530	994,760

The software application we use to process property tax information in Lane County, Ascend, assigns party numbers to each individual listed on an account. When new records are entered or current records are updated, the system checks for an exact match on the name. If an exact match is found, the same party number is assigned. If no exact match is found, a new party number is assigned.



## Top Taxpayers for Tax Year 2012 For Tax District LINN-BENTON-LINCOLN ESD

Rank	Party Number	TaxPayer Name	# of Parcels	Tax Amount	Assessed Amt	Market Amt
1	1053068	EMERALD PUD	3	27,645.37	2,825,000	2,825,000
2	1123154	MONROE GOLF LLC	5	21,219.43	2,443,720	4,608,938
3	1130507	NORTHWEST PIPELINE CORP	1	16,386.17	1,689,400	1,689,400
4	1076640	HAYWORTH FAMILY LTD PTRSHP	9	15,928.32	1,549,686	4,272,112
5	1439742	FEATHERLAND FARMS INC	2	11,853.69	1,154,397	1,496,312
6	1364754	SEA PERCH RV RESORT LLC	41	8,613.67	1,189,350	1,276,879
7	1112516	MARSHALL MELITA E	1	7,546.32	1,015,679	1,220,377
8	1110628	MAGNUSON NORMAN D & DEBRA K	1	6,939.91	715,499	715,499
9	1360745	ESSOE GABOR & KELLEY	1	6,576.99	893,641	917,792
10	1199750	ZELLNER GEO & EMILY K	1	5,603.55	552,523	799,760

The software application we use to process property tax information in Lane County, Ascend, assigns party numbers to each individual listed on an account. When new records are entered or current records are updated, the system checks for an exact match on the name. If an exact match is found, the same party number is assigned. If no exact match is found, a new party number is assigned.



## Top Taxpayers for Tax Year 2012 For Tax District LOWELL SCHOOL DISTRICT 71

Rank	Party Number	TaxPayer Name	# of Parcels	Tax Amount	Assessed Amt	Market Amt
1	1253045	WEYERHAEUSER COMPANY	93	63,592.52	8,388,720	13,899,301
2	1182000	TU-MAC INC	1	31,898.38	2,775,220	2,775,220
3	1183127	UNION PACIFIC RAILROAD CO	2	21,383.75	2,844,000	3,881,694
4	1116544	MCDOUGAL NORMAN N	10	16,673.03	1,715,821	2,602,228
5	1108464	LOWELL INDUSTRIAL DEVELOPMENT	3	15,488.54	1,345,217	1,350,538
6	1014896	BERG DONALD A	2	14,490.63	343,972	543,335
7	1244982	LEVEL 3 COMMUNICATIONS LLC	3	10,756.43	1,397,600	1,397,600
8	1429718	FALL CREEK STEWART FARM LLC	1	10,644.86	1,050,269	1,394,961
9	1014874	BERG D ANSON	1	9,102.22	272,162	542,834
10	1399994	HAYDEN LYNETTE A	2	8,853.59	932,312	1,052,397

The software application we use to process property tax information in Lane County, Ascend, assigns party numbers to each individual listed on an account. When new records are entered or current records are updated, the system checks for an exact match on the name. If an exact match is found, the same party number is assigned. If no exact match is found, a new party number is assigned.



#### Top Taxpayers for Tax Year 2012 For Tax District MAPLETON SCHOOL DISTRICT 32

Rank	Party Number	TaxPayer Name	# of Parcels	Tax Amount	Assessed Amt	Market Amt
1	1387841	ROSBORO LLC	109	55,184.79	6,659,775	11,274,917
2	1445248	COOS BAY RAILROAD OPERATING COMPANY LLC	7	32,981.07	3,740,000	3,740,000
3	1042502	DAVIDSON INDUSTRIES INC	56	32,385.21	3,195,310	6,467,299
4	1030269	CENTRAL LINCOLN PUD	20	28,692.80	2,985,000	2,985,000
5	1440461	OXBOW TIMBER I LLC	32	15,571.07	1,924,571	3,152,560
6	1314712	PLUM CREEK TIMBERLANDS LP	26	14,094.82	1,695,293	2,721,442
7	1281847	DIVERSIFIED WOOD RESOURCES LLC	11	13,554.48	1,324,965	1,552,155
8	1444759	NEW GROWTH LLC	21	8,597.48	939,127	1,873,199
9	1423392	CENTURYLINK	12	8,219.86	821,900	821,900
10	1174913	SWISSHOME ENTERPRISES INC	5	8,020.63	718,931	991,399

The software application we use to process property tax information in Lane County, Ascend, assigns party numbers to each individual listed on an account. When new records are entered or current records are updated, the system checks for an exact match on the name. If an exact match is found, the same party number is assigned. If no exact match is found, a new party number is assigned.



## Top Taxpayers for Tax Year 2012 For Tax District MARCOLA SCHOOL DISTRICT 79J

Rank	Party Number	TaxPayer Name	# of Parcels	Tax Amount	Assessed Amt	Market Amt
1	1253045	WEYERHAEUSER COMPANY	161	136,142.50	19,023,498	32,983,261
2	1053068	EMERALD PUD	4	26,114.18	3,084,000	3,084,000
3	1193650	WILLAMETTANS INC	3	9,297.92	1,054,908	2,306,405
4	1089293	JENSEN JERALD J & C D	2	6,017.61	665,567	1,109,131
5	1385571	SELANDER RICHARD L & TONI M	1	5,773.35	648,025	681,541
6	1109099	LUNDGREN CLAUDINE	3	5,515.86	586,923	910,543
7	1264831	RUTAN ROGER & KAREN	2	5,504.87	600,646	752,319
8	1369240	SOUTH COUNTY INVESTMENTS LLC	12	5,330.74	691,849	801,804
9	1306226	MILLER JOSEPH F	2	5,159.33	595,644	663,667
10	1383269	OFFUTT ERNEST & REBECCA M	2	4,981.76	216,484	239,061

The software application we use to process property tax information in Lane County, Ascend, assigns party numbers to each individual listed on an account. When new records are entered or current records are updated, the system checks for an exact match on the name. If an exact match is found, the same party number is assigned. If no exact match is found, a new party number is assigned.



### Top Taxpayers for Tax Year 2012 For Tax District MCKENZIE SCHOOL DISTRICT 68

Rank	Party Number	TaxPayer Name	# of Parcels	Tax Amount	Assessed Amt	Market Amt
1	1253045	WEYERHAEUSER COMPANY	141	180,205.46	19,500,377	31,436,338
2	1401730	LOG CABIN LLC	37	33,212.02	3,256,236	3,468,353
3	1434057	MCKENZIE PROPERTY HOLDINGS LLC	2	33,145.90	3,196,343	5,254,340
4	1180201	TOKATEE LAND CO LTD PTRSHP	1	28,574.26	3,101,212	5,931,153
5	1193369	WILEY MTN INC	4	23,393.77	2,253,979	3,905,599
6	1153193	ROSBORO LUMBER CO	43	22,429.44	2,434,334	4,223,645
7	1153204	ROSBORO LUMBER COMPANY LLC	17	16,106.09	1,731,587	2,796,734
8	1280702	SOLOMON KATHY D	4	15,537.80	1,525,525	2,267,135
9	1365624	HARBICK DARIN & KAIL	2	15,432.09	1,480,445	2,112,125
10	1118921	MEEKER ROBERT J	2	13,233.44	1,181,804	1,647,785

The software application we use to process property tax information in Lane County, Ascend, assigns party numbers to each individual listed on an account. When new records are entered or current records are updated, the system checks for an exact match on the name. If an exact match is found, the same party number is assigned. If no exact match is found, a new party number is assigned.





### Top Taxpayers for Tax Year 2012 For Tax District MONROE SCHOOL DISTRICT 1J

Rank	Party Number	TaxPayer Name	# of Parcels	Tax Amount	Assessed Amt	Market Amt
1	1123154	MONROE GOLF LLC	5	21,219.43	2,443,720	4,608,938
2	1101879	LANGENDOERFER ANGELA	1	2,984.96	358,721	358,721
3	1071229	HABBESTAD GEORGE D & J M	2	2,638.73	304,422	617,846
4	1230082	CLEETON BRUCE C & JUDY M	1	2,568.82	308,711	308,711
5	1204313	REED ROBERT DALE	1	2,528.65	295,922	295,922
6	1045716	DETERING RONALD E	3	2,457.51	288,331	700,542
7	1172766	STRODA ROBT J & CAROL ANN	2	2,403.45	282,026	610,406
8	1319393	BORDEN ROBERT T JR	2	2,379.02	276,003	296,057
9	1409176	PETERSON FRANCIS E	6	2,292.97	266,205	639,130
10	1004498	ALLEN MERLE D II & K J	1	2,236.34	268,756	268,756

The software application we use to process property tax information in Lane County, Ascend, assigns party numbers to each individual listed on an account. When new records are entered or current records are updated, the system checks for an exact match on the name. If an exact match is found, the same party number is assigned. If no exact match is found, a new party number is assigned.



### Top Taxpayers for Tax Year 2012 For Tax District OAKRIDGE SCHOOL DISTRICT 76

Rank	Party Number	TaxPayer Name	# of Parcels	Tax Amount	Assessed Amt	Market Amt
1	1183127	UNION PACIFIC RAILROAD CO	9	98,132.26	10,416,468	14,212,688
2	1160304	SENECA TIMBER COMPANY LIMITED PTRSHP	54	51,466.88	5,929,770	9,573,053
3	1259170	CASEY & CASEY LLC	61	36,154.45	2,199,525	2,282,035
4	1147129	RAY'S FOOD PLACE	6	26,522.36	1,637,691	2,207,131
5	1244982	LEVEL 3 COMMUNICATIONS LLC	3	25,075.33	2,826,700	2,826,700
6	1387378	LETAP LLC	3	21,144.13	1,289,959	1,732,426
7	1377866	TWO J'S DEVELOPMENT CO	34	18,175.36	1,114,156	1,118,131
8	1135140	OWEN WILLIAM W JR	12	15,849.30	1,088,865	1,168,909
9	1423392	CENTURYLINK	5	14,068.53	943,300	943,300
10	1181993	TTX COMPANY	3	12,423.68	1,493,800	1,493,800

The software application we use to process property tax information in Lane County, Ascend, assigns party numbers to each individual listed on an account. When new records are entered or current records are updated, the system checks for an exact match on the name. If an exact match is found, the same party number is assigned. If no exact match is found, a new party number is assigned.



### Top Taxpayers for Tax Year 2012 For Tax District PLEASANT HILL SCHOOL DISTRICT 1

Rank	Party Number	TaxPayer Name	# of Parcels	Tax Amount	Assessed Amt	Market Amt
1	1053068	EMERALD PUD	8	86,148.83	8,978,000	8,978,000
2	1130492	NORTHWEST NATURAL GAS CO	3	28,408.17	3,036,000	3,036,000
3	1253045	WEYERHAEUSER COMPANY	43	23,416.27	2,676,540	4,500,779
4	1066117	GIUSTINA LAND & TIMBER CO	37	20,838.50	2,364,819	4,465,653
5	1116556	MCDOUGAL RICHARD N	2	19,435.91	2,072,920	2,072,920
6	1183127	UNION PACIFIC RAILROAD CO	4	19,077.23	2,174,270	3,158,894
7	1108033	LOST CREEK TIMBER	20	17,621.33	2,012,381	3,242,415
8	1395860	ZIEMSKI GLENN	2	17,386.84	1,798,223	1,932,057
9	1387182	JOHN FAMILY TRUST	1	15,812.76	569,577	569,577
10	1361481	SYKES BELLA CASA MHP LLC	1	14,089.59	1,428,993	2,093,058

The software application we use to process property tax information in Lane County, Ascend, assigns party numbers to each individual listed on an account. When new records are entered or current records are updated, the system checks for an exact match on the name. If an exact match is found, the same party number is assigned. If no exact match is found, a new party number is assigned.



## Top Taxpayers for Tax Year 2012 For Tax District SIUSLAW SCHOOL DISTRICT 97J

Rank	Party Number	TaxPayer Name	# of Parcels	Tax Amount	Assessed Amt	Market Amt
1	1030269	CENTRAL LINCOLN PUD	29	234,948.80	21,920,000	21,920,000
2	1225849	FRED MEYER STORES INC	1	101,226.60	7,653,954	11,511,284
3	1395935	SPRUCE PARTNERS LLC	16	89,079.53	6,735,486	8,965,476
4	1411819	CHARTER COMMUNICATIONS	4	83,074.67	6,776,000	10,669,528
5	1408114	COLUMBIA STATE BANK	110	62,684.68	5,000,056	5,670,027
6	1416797	ON PAR PROPERTIES LLC	78	61,781.99	4,946,086	7,918,008
7	1155476	SAFEWAY INC STORE #363	1	56,939.45	4,305,310	8,005,667
8	1134039	OREGON PACIFIC BANKING CO	4	54,053.34	4,087,085	5,286,494
9	1404193	CUDDEBACK CO	2	46,442.70	3,521,280	3,717,122
10	1159597	SEA LION CAVES	4	41,965.89	5,031,153	5,162,371

The software application we use to process property tax information in Lane County, Ascend, assigns party numbers to each individual listed on an account. When new records are entered or current records are updated, the system checks for an exact match on the name. If an exact match is found, the same party number is assigned. If no exact match is found, a new party number is assigned.



### Top Taxpayers for Tax Year 2012 For Tax District SOUTH LANE SCHOOL DISTRICT 45J

Rank	Party Number	TaxPayer Name	# of Parcels	Tax Amount	Assessed Amt	Market Amt
1	1253045	WEYERHAEUSER COMPANY	612	398,368.94	44,925,234	79,034,630
2	1404462	WEYERHAEUSER NR COMPANY	8	151,730.44	16,338,807	16,628,542
3	1053068	EMERALD PUD	4	114,061.39	11,927,000	11,927,000
4	1236746	WAL-MART REAL ESTATE BUSINESS TRUST	1	108,255.86	6,340,355	9,141,488
5	1135628	PACIFICORP (PP&L)	10	106,096.77	9,394,000	9,394,000
6	1271845	VILLAGE GREEN RESORT LLC	3	92,620.34	5,525,855	6,492,208
7	1224783	SPRING INVESTMENTS LLC	1	90,871.30	5,322,172	7,657,073
8	1130492	NORTHWEST NATURAL GAS CO	7	84,419.48	7,110,000	7,110,000
9	1155475	SAFEWAY INC STORE #1458	3	83,596.03	4,896,072	6,466,115
10	1335641	SUNRISE RIDGE LLC	54	79,129.96	4,856,559	5,002,952

The software application we use to process property tax information in Lane County, Ascend, assigns party numbers to each individual listed on an account. When new records are entered or current records are updated, the system checks for an exact match on the name. If an exact match is found, the same party number is assigned. If no exact match is found, a new party number is assigned.



## Top Taxpayers for Tax Year 2012 For Tax District SPRINGFIELD SCHOOL DISTRICT 19

Rank	Party Number	TaxPayer Name	# of Parcels	Tax Amount	Assessed Amt	Market Amt
1	1400229	IP EAT THREE LLC	23	3,770,391.30	225,962,099	227,423,714
2	1063845	GATEWAY MALL PARTNERS	5	1,083,423.79	63,219,398	87,047,019
3	1411830	COMCAST CORPORATION	2	609,544.95	35,556,700	52,760,690
4	1368105	ROSBORO LLC	3	456,528.18	27,360,281	27,360,281
5	1437642	SHEPARD INVESTMENT GROUP LLC	141	455,863.83	27,035,788	35,411,473
6	1311822	MCKENZIE WILLAMETTE REGIONAL MEDICAL CTR	2	409,189.17	23,869,309	43,146,950
7	1096742	KINGSFORD MANUFACTURING CO	3	380,935.27	22,826,469	23,200,268
8	1296675	BRENTWOOD ESTATES LLC	6	343,066.35	20,015,932	31,541,519
9	1399845	ARCLIN USA INC	5	285,787.83	16,493,299	16,493,299
10	1181679	TRUSERV CORPORATION	1	265,552.71	15,490,536	22,283,164

The software application we use to process property tax information in Lane County, Ascend, assigns party numbers to each individual listed on an account. When new records are entered or current records are updated, the system checks for an exact match on the name. If an exact match is found, the same party number is assigned. If no exact match is found, a new party number is assigned.



### Top Taxpayers for Tax Year 2012 For Tax District BAILEY SPENCER RURAL FIRE PROTECTION DIS

Rank	Party Number	TaxPayer Name	# of Parcels	Tax Amount	Assessed Amt	Market Amt
1	1394771	LANZ BRENT S	1	14,204.28	1,048,531	1,673,891
2	1219733	MONTGOMERY DENISE CUDDEBACK	2	6,743.94	608,305	736,508
3	1080595	HIRONS PHYLLIS J	1	6,699.91	577,844	754,718
4	1443745	CHAPPELL JAY H	1	6,528.83	641,435	660,858
5	1423740	WOLFE MICHAEL L & DENISE L	1	6,415.03	630,664	817,445
6	1433472	KIERAN ROBERT G & CHRISTIE FRANCES I	1	6,120.44	583,693	621,877
7	1409501	ZIENTARA KENNETH A	2	5,917.70	493,858	826,319
8	1031805	CHILDS MARK H & CINDI K	1	5,521.15	541,911	740,710
9	1154253	ROYER RUSSELL C & LINDA K	1	5,354.01	431,675	636,759
10	1378539	YOUNG MICHAEL T & KATHERINE L	1	5,256.69	511,522	523,589

The software application we use to process property tax information in Lane County, Ascend, assigns party numbers to each individual listed on an account. When new records are entered or current records are updated, the system checks for an exact match on the name. If an exact match is found, the same party number is assigned. If no exact match is found, a new party number is assigned.





### Top Taxpayers for Tax Year 2012 For Tax District COBURG RURAL FIRE PROTECTION DISTRICT

Rank	Party Number	TaxPayer Name	# of Parcels	Tax Amount	Assessed Amt	Market Amt
1	1263924	4710 LLC	4	534,610.26	38,081,180	38,081,180
2	1158345	SCHOELLHORN ENTERPRISES INC	4	110,177.82	7,486,276	8,502,320
3	1053068	EMERALD PUD	5	59,171.97	6,166,000	6,166,000
4	1317494	GEORGIA 01 LLC	2	58,956.50	4,161,332	4,653,823
5	1377062	CPM DEVELOPMENT CORPORATION	3	58,004.50	6,198,920	6,239,969
6	1284376	COBURG 5 LLC	6	52,596.24	3,464,382	7,669,590
7	1114725	MBM GROUP LLC	13	50,013.08	3,301,172	6,868,200
8	1415181	MONACO RV LLC	1	48,909.99	3,483,940	3,483,940
9	1436687	PNW EXCHANGE LLC	5	40,881.48	4,241,308	5,694,331
10	1259581	PAUL D WILLIAMS LLC	5	38,370.44	2,549,162	5,944,242

The software application we use to process property tax information in Lane County, Ascend, assigns party numbers to each individual listed on an account. When new records are entered or current records are updated, the system checks for an exact match on the name. If an exact match is found, the same party number is assigned. If no exact match is found, a new party number is assigned.



## Top Taxpayers for Tax Year 2012 For Tax District DEXTER RURAL FIRE PROTECTION DISTRICT

Rank	Party Number	TaxPayer Name	# of Parcels	Tax Amount	Assessed Amt	Market Amt
1	1053068	EMERALD PUD	3	21,298.95	2,097,000	2,097,000
2	1133147	ON THE WAY INC	3	9,409.37	881,633	1,172,082
3	1034041	CLINE TIMOTHY RYAN	1	7,574.46	710,329	790,812
4	1309758	ALMEIDA GRACE B	1	7,362.40	464,761	464,761
5	1437642	SHEPARD INVESTMENT GROUP LLC	1	7,361.51	689,810	999,810
6	1122054	MINTON RUSSELL LEONARD	1	6,837.01	230,704	323,318
7	1189065	BJ REAL PROPERTIES LLC	2	6,389.35	598,714	875,582
8	1393844	EVERETT CLIFFORD ADAMS	4	5,588.07	539,185	779,187
9	1415155	WILLETT TIMOTHY CHARLES & MICHELLE EBLE	1	5,277.49	517,540	705,919
10	1264672	SPECKMAN CALVIN A	2	4,747.64	464,108	728,252

The software application we use to process property tax information in Lane County, Ascend, assigns party numbers to each individual listed on an account. When new records are entered or current records are updated, the system checks for an exact match on the name. If an exact match is found, the same party number is assigned. If no exact match is found, a new party number is assigned.



## Top Taxpayers for Tax Year 2012 For Tax District EUGENE RURAL FIRE PROTECTION DISTRICT 1

Rank	Party Number	TaxPayer Name	# of Parcels	Tax Amount	Assessed Amt	Market Amt
1	1295932	FISHER BROADCASTING-OREGON TV LLC	4	36,834.85	3,726,950	3,726,950
2	1298661	FISHER BROADCASTING ORE TV LLC	1	20,151.97	2,042,649	2,042,649
3	1432248	JDN PROPERTIES II LLC	2	15,658.71	1,509,239	1,674,454
4	1400856	ZAUNER RONALD & MARGO GREENE	3	12,008.22	1,154,318	1,359,278
5	1099026	KOSEK PETER	1	9,881.40	1,001,602	1,001,602
6	1421837	HAUCK ERIK F & NICOLE M	2	9,141.28	876,962	997,865
7	1026884	CALIFORNIA OREGON BROADCASTING INC	6	9,101.79	821,859	1,008,250
8	1326728	HAUGLAND ALEXANDER D	2	8,908.55	869,794	922,047
9	1184683	VANVOORHIS RODGER A & P C	1	8,699.59	881,809	881,809
10	1355706	OGLE BRAD & JULIE	1	7,346.50	643,362	843,232

The software application we use to process property tax information in Lane County, Ascend, assigns party numbers to each individual listed on an account. When new records are entered or current records are updated, the system checks for an exact match on the name. If an exact match is found, the same party number is assigned. If no exact match is found, a new party number is assigned.



# Top Taxpayers for Tax Year 2012 For Tax District GOSHEN RURAL FIRE PROTECTION DISTRICT

Rank	Party Number	TaxPayer Name	# of Parcels	Tax Amount	Assessed Amt	Market Amt
1	1208942	JOHNSON CRUSHERS INTERNATIONAL INC	7	132,089.72	13,379,551	13,687,192
2	1053068	EMERALD PUD	7	78,630.66	7,936,000	7,936,000
3	1193654	WILLAMETTE BEVERAGE CO	6	47,814.39	4,622,070	6,024,502
4	1130507	NORTHWEST PIPELINE CORP	3	39,959.28	3,083,200	3,083,200
5	1434807	HENTON COLBY	8	35,459.59	3,589,602	3,654,011
6	1130492	NORTHWEST NATURAL GAS CO	5	26,609.72	2,683,000	2,683,000
7	1406969	WEYERHAEUSER NR COMPANY	5	18,895.74	1,826,593	3,695,970
8	1324243	SOUTH EUGENE STORAGE LLC	2	16,410.40	1,586,343	2,284,772
9	1219503	WALSH HOLDING LLC	3	16,095.08	1,557,799	2,598,058
10	1170117	STATON COMPANIES INC	1	15,603.55	1,582,301	1,582,301

The software application we use to process property tax information in Lane County, Ascend, assigns party numbers to each individual listed on an account. When new records are entered or current records are updated, the system checks for an exact match on the name. If an exact match is found, the same party number is assigned. If no exact match is found, a new party number is assigned.



## Top Taxpayers for Tax Year 2012 For Tax District HAZELDELL RURAL FIRE PROTECTION DISTRICT

Rank	Party Number	TaxPayer Name	# of Parcels	Tax Amount	Assessed Amt	Market Amt
1	1392606	WESTFIR INVESTMENTS LLC	2	10,799.25	948,060	1,634,891
2	1032804	CIRCLE BAR PROPRIETARY	1	4,847.80	425,585	657,254
3	1124438	MORITZ EUGENE D & VIANN O	6	4,481.88	388,118	802,897
4	1125157	MOSES BRUCE R & JAN E	1	3,895.30	361,806	390,514
5	1301836	BRIEGLEB KENNETH B & DIANE M	2	3,777.27	350,509	359,175
6	1135140	OWEN WILLIAM W JR	2	3,698.88	334,559	356,618
7	1012172	BATCHELOR DAVID M & JANET L	1	3,670.40	336,011	336,011
8	1328591	FRELICH PETER R	1	3,527.12	320,165	338,752
9	1195362	WILSON MARGARET A	2	3,243.26	273,092	345,793
10	1427448	GRIFFITH WARREN G & SUSAN M	1	3,152.50	293,904	293,904

The software application we use to process property tax information in Lane County, Ascend, assigns party numbers to each individual listed on an account. When new records are entered or current records are updated, the system checks for an exact match on the name. If an exact match is found, the same party number is assigned. If no exact match is found, a new party number is assigned.



## Top Taxpayers for Tax Year 2012 For Tax District JUNCTION CITY RURAL FIRE PROTECTION DIST

Rank	Party Number	TaxPayer Name	# of Parcels	Tax Amount	Assessed Amt	Market Amt
1	1427463	LEE RONALD E	5	106,851.43	7,233,581	7,983,967
2	1053068	EMERALD PUD	8	93,845.15	9,949,000	9,949,000
3	1224271	MID-VALLEY PROPERTIES OF OREGON LLC	1	89,305.19	5,887,465	9,525,036
4	1437432	COUNTRY COACH PROPERTIES LLC	1	72,534.14	3,595,961	3,969,131
5	1402526	LEE ROBERT B	11	69,072.02	4,645,112	4,830,820
6	1405018	LSREF GOLDEN PROPERTY 14 (OR) II LLC	1	57,080.80	3,791,386	4,010,825
7	1155477	SAFEWAY INC STORE #386	2	55,448.94	3,655,484	5,096,801
8	1130492	NORTHWEST NATURAL GAS CO	7	48,184.32	4,444,000	4,444,000
9	1002557	ACTA LIMITED PARTNERSHIP	6	45,438.54	3,059,012	5,270,342
10	1411830	COMCAST CORPORATION	2	45,147.56	4,028,500	5,977,676

The software application we use to process property tax information in Lane County, Ascend, assigns party numbers to each individual listed on an account. When new records are entered or current records are updated, the system checks for an exact match on the name. If an exact match is found, the same party number is assigned. If no exact match is found, a new party number is assigned.





## Top Taxpayers for Tax Year 2012 For Tax District LAKE CREEK RURAL FIRE PROTECTION DIST

Rank	Party Number	TaxPayer Name	# of Parcels	Tax Amount	Assessed Amt	Market Amt
1	1434484	GEE DANIEL & HAPS-GEE MAYA	2	22,455.45	2,078,554	2,532,187
2	1141439	PIONEER TELEPHONE COOP	3	6,384.57	647,600	647,600
3	1441006	CROY JEFFREY F	3	5,110.66	290,651	338,222
4	1090371	JOHNSON DAVID ALAN & JANET M	1	3,245.78	322,570	335,697
5	1351423	GEE DANIEL T	1	2,904.76	268,875	374,320
6	1438651	CARLSON DAVID Q	1	2,895.30	267,999	347,764
7	1249270	MCVAY HAZEL A TE	5	2,781.48	253,752	431,786
8	1295769	OTT CODY	2	2,766.99	249,989	370,306
9	1432352	OBERLANDER LAKE HOUSE LLC	1	2,739.77	277,901	277,901
10	1326005	HUNTER PHILLIP M & CHERYL A	1	2,739.13	271,115	271,115

The software application we use to process property tax information in Lane County, Ascend, assigns party numbers to each individual listed on an account. When new records are entered or current records are updated, the system checks for an exact match on the name. If an exact match is found, the same party number is assigned. If no exact match is found, a new party number is assigned.



## Top Taxpayers for Tax Year 2012 For Tax District LANE COUNTY FIRE DISTRICT #1

Rank	Party Number	TaxPayer Name	# of Parcels	Tax Amount	Assessed Amt	Market Amt
1	1358980	DUBLIN INVESTMENTS LLC	1	134,028.31	7,539,043	7,709,872
2	1382259	ATR LAND LLC	35	95,168.70	5,298,172	8,747,592
3	1435198	SENECA NOTI LLC	13	86,636.35	7,600,381	7,905,583
4	1053068	EMERALD PUD	8	86,041.45	7,073,000	7,073,000
5	1359343	VAUGHN LAND LLC	3	43,462.80	5,039,386	5,046,233
6	1334741	SHALIMAR MOBILE HOME PARK LLC	2	39,968.52	2,182,951	3,547,121
7	1057190	FERN RIDGE SHORES LLC	2	34,560.42	2,878,777	4,071,098
8	1433067	HOLTE ARDIS	2	33,553.28	1,839,519	2,275,039
9	1328239	TIMBERLINE PROPERTY INVESTMENTS LLC	6	33,343.82	1,821,131	2,178,848
10	1301093	HAMMER-VENETA LLC	1	31,551.87	1,723,261	3,362,757

The software application we use to process property tax information in Lane County, Ascend, assigns party numbers to each individual listed on an account. When new records are entered or current records are updated, the system checks for an exact match on the name. If an exact match is found, the same party number is assigned. If no exact match is found, a new party number is assigned.





## Top Taxpayers for Tax Year 2012 For Tax District LANE RURAL FIRE/RESCUE

Rank	Party Number	TaxPayer Name	# of Parcels	Tax Amount	Assessed Amt	Market Amt
1	1160801	SFPP LP	19	310,882.85	29,200,832	29,794,568
2	1160295	SENECA SAWMILL CO	11	241,349.12	22,643,054	23,536,593
3	1426043	HEARTHSIDE FOOD SOLUTIONS LLC	3	203,663.02	18,136,460	18,136,460
4	1382435	GEORGIA PACIFIC CHEMICALS LLC	2	101,600.26	9,548,448	9,548,448
5	1402532	PETERSON PACIFIC CORP	3	100,282.51	9,346,431	10,158,860
6	1433725	NORTHWEST HARDWOODS INC	8	99,831.25	9,332,617	9,754,481
7	1116746	MCFARLAND L D CO	3	83,528.29	7,850,034	7,850,034
8	1248625	GMD INVESTMENTS LLC	28	75,519.13	6,908,693	17,911,010
9	1427234	STATES INDUSTRIES LLC	7	75,341.43	7,071,669	7,641,395
10	1310153	LARANE INVESTMENTS LLC	13	73,075.34	6,783,699	7,464,985

The software application we use to process property tax information in Lane County, Ascend, assigns party numbers to each individual listed on an account. When new records are entered or current records are updated, the system checks for an exact match on the name. If an exact match is found, the same party number is assigned. If no exact match is found, a new party number is assigned.



## Top Taxpayers for Tax Year 2012 For Tax District LORANE RURAL FIRE PROTECTION DISTRICT

Rank	Party Number	TaxPayer Name	# of Parcels	Tax Amount	Assessed Amt	Market Amt
1	1245202	KING ESTATE WINERY LIMITED PRTSHP 99%	5	13,181.75	1,264,739	2,702,471
2	1053068	EMERALD PUD	1	8,166.58	856,000	856,000
3	1095679	KESTER LINDE TE	2	6,298.59	660,201	660,201
4	1372998	TANDROW JAMES M	2	4,896.95	469,819	539,505
5	1432500	HATHWAY ROLAND & KLOPP ELLIE	1	4,314.46	289,568	322,789
6	1030335	CERNOZUBOV-DIGMAN KATARINA	2	4,153.33	429,231	696,518
7	1105364	LEWELLEN MICHAEL D	2	3,766.46	350,838	421,453
8	1118381	MCNUTT JAMES P & MARGARET S	1	3,468.21	363,530	363,530
9	1247535	FEDERAL NATIONAL MORTGAGE ASSOCIATION	1	3,273.06	343,074	343,074
10	1116314	MCDONALD BRUCE & B J	1	3,197.50	335,153	342,188

The software application we use to process property tax information in Lane County, Ascend, assigns party numbers to each individual listed on an account. When new records are entered or current records are updated, the system checks for an exact match on the name. If an exact match is found, the same party number is assigned. If no exact match is found, a new party number is assigned.





## Top Taxpayers for Tax Year 2012 For Tax District LOWELL RURAL FIRE PROTECTION DISTRICT

Rank	Party Number	TaxPayer Name	# of Parcels	Tax Amount	Assessed Amt	Market Amt
1	1182000	TU-MAC INC	1	31,898.38	2,775,220	2,775,220
2	1108464	LOWELL INDUSTRIAL DEVELOPMENT	3	15,488.54	1,345,217	1,350,538
3	1116544	MCDOUGAL NORMAN N	5	12,635.02	1,238,508	1,754,840
4	1429718	FALL CREEK STEWART FARM LLC	1	10,644.86	1,050,269	1,394,961
5	1399994	HAYDEN LYNETTE A	1	8,783.42	931,790	1,006,402
6	1404693	C & S DEVELOPMENTS INC	22	8,326.56	686,973	851,998
7	1403218	JASPER MOUNTAIN	2	8,186.26	2,505,392	3,298,435
8	1163571	SIMPSON KERNEY J	1	7,641.01	777,750	877,349
9	1255449	SENN LAURENCE E & CYNTHIA M	1	6,988.34	681,357	882,249
10	1317880	GEORGE WILLIAM D & RUTH M	4	6,483.90	523,859	740,684

The software application we use to process property tax information in Lane County, Ascend, assigns party numbers to each individual listed on an account. When new records are entered or current records are updated, the system checks for an exact match on the name. If an exact match is found, the same party number is assigned. If no exact match is found, a new party number is assigned.



# LANE COUNTY OFFICE ON THE COUNTY

## Top Taxpayers for Tax Year 2012 For Tax District MAPLETON FIRE DEPARTMENT

Rank	Party Number	TaxPayer Name	# of Parcels	Tax Amount	Assessed Amt	Market Amt
1	1042502	DAVIDSON INDUSTRIES INC	28	26,421.66	2,506,942	3,208,122
2	1030269	CENTRAL LINCOLN PUD	5	20,529.21	2,063,000	2,063,000
3	1445248	COOS BAY RAILROAD OPERATING COMPANY LLC	2	13,707.80	1,422,000	1,422,000
4	1423392	CENTURYLINK	5	7,898.16	784,200	784,200
5	1411819	CHARTER COMMUNICATIONS	2	6,701.48	646,000	1,017,196
6	1299329	MCCOY DONALD L	2	4,923.84	459,581	513,038
7	1254408	FOSS DELORES J TE	2	3,634.97	344,284	382,033
8	1078186	HENDRICKSEN JAY & CHARLOTTA	2	3,626.32	320,826	522,407
9	1261320	LACKEY WILLIAM E & FLEETA M	1	3,619.10	356,347	356,347
10	1360066	SCHMIDT MARK	1	3,606.60	336,024	361,555

The software application we use to process property tax information in Lane County, Ascend, assigns party numbers to each individual listed on an account. When new records are entered or current records are updated, the system checks for an exact match on the name. If an exact match is found, the same party number is assigned. If no exact match is found, a new party number is assigned.



## Top Taxpayers for Tax Year 2012 For Tax District MCKENZIE RURAL FIRE PROTECTION DISTRICT

Rank	Party Number	TaxPayer Name	# of Parcels	Tax Amount	Assessed Amt	Market Amt
1	1204119	RIVERRIDGE EXCAV & LOGGING INC	1	16,745.55	1,150,623	1,150,623
2	1117563	MCKENZIE RIVER GOLF COURSE	3	13,327.52	1,308,465	2,372,775
3	1118921	MEEKER ROBERT J	1	13,016.05	1,165,637	1,281,890
4	1013294	BECK RYAN A	1	11,738.71	1,152,458	1,374,101
5	1228835	QUESADA ANTHONY & BOWERS ANN	1	10,432.33	971,288	971,288
6	1423392	CENTURYLINK	5	10,114.19	1,027,200	1,027,200
7	1361704	KINVILLE LINDA GAIL	1	10,098.52	1,040,837	1,040,837
8	1338365	DERSHAM & DERSHAM PROPERTIES LLC	2	9,976.58	873,128	1,613,496
9	1313761	FINNEY JAMES B JR	2	9,970.63	927,511	1,037,431
10	1400309	ILLAHE PROPERTIES LLC	2	9,761.11	868,084	1,575,848

The software application we use to process property tax information in Lane County, Ascend, assigns party numbers to each individual listed on an account. When new records are entered or current records are updated, the system checks for an exact match on the name. If an exact match is found, the same party number is assigned. If no exact match is found, a new party number is assigned.



## Top Taxpayers for Tax Year 2012 For Tax District MOHAWK VALLEY RURAL FIRE PROTECTION DIST

Rank	Party Number	TaxPayer Name	# of Parcels	Tax Amount	Assessed Amt	Market Amt
1	1053068	EMERALD PUD	6	71,921.23	7,817,000	7,817,000
2	1168827	SPRINGFIELD COUNTRY CLUB	6	27,103.46	2,700,523	4,938,937
3	1264299	REID THOMAS S & KAREN G WEISSMAN- REID	1	10,127.32	860,508	1,706,991
4	1425690	CLAEYS DONALD W & KATHLEEN O	1	8,763.31	756,339	1,045,001
5	1290177	LIVERMORE DOUGLAS S & DIANE K	1	8,088.82	687,299	1,198,485
6	1169547	STAMPE WADE L & HELEN H	1	8,019.56	681,414	1,271,921
7	1193650	WILLAMETTANS INC	2	7,873.19	869,072	1,581,218
8	1338357	GREEN FRIEDA G	13	7,792.13	758,884	1,376,896
9	1428661	PORTZ JONATHAN J & GINIA A	1	7,673.93	803,191	803,191
10	1178760	THOMPSON JAMES E & LEEANN	1	7,618.17	797,252	835,201

The software application we use to process property tax information in Lane County, Ascend, assigns party numbers to each individual listed on an account. When new records are entered or current records are updated, the system checks for an exact match on the name. If an exact match is found, the same party number is assigned. If no exact match is found, a new party number is assigned.



## Top Taxpayers for Tax Year 2012 For Tax District MONROE RURAL FIRE PROTECTION DISTRICT 5J

Rank	Party Number	TaxPayer Name	# of Parcels	Tax Amount	Assessed Amt	Market Amt
1	1123154	MONROE GOLF LLC	4	19,540.83	2,213,026	4,144,932
2	1365760	MASSEY PAUL W	1	3,838.17	130,018	290,907
3	1097251	KITCHEN RICHARD C & JEAN M	1	3,764.84	452,445	452,445
4	1388856	HAGEY DAVID E & LAURA	1	3,323.43	397,202	727,557
5	1101879	LANGENDOERFER ANGELA	1	2,984.96	358,721	358,721
6	1176693	TAYLOR FRANK D & LYNDA S	1	2,869.10	331,897	353,367
7	1126401	MURRAY DONALD E & E A	1	2,715.94	324,595	327,585
8	1421237	DRAKE A DALLICE	1	2,640.13	317,282	317,282
9	1051567	EDWARDS MICHAEL D & RITA S	1	2,617.26	311,428	316,594
10	1230082	CLEETON BRUCE C & JUDY M	1	2,568.82	308,711	308,711

The software application we use to process property tax information in Lane County, Ascend, assigns party numbers to each individual listed on an account. When new records are entered or current records are updated, the system checks for an exact match on the name. If an exact match is found, the same party number is assigned. If no exact match is found, a new party number is assigned.





## Top Taxpayers for Tax Year 2012 For Tax District PLEASANT HILL RURAL FIRE PROTECTION DIST

Rank	Party Number	TaxPayer Name	# of Parcels	Tax Amount	Assessed Amt	Market Amt
1	1053068	EMERALD PUD	3	58,190.04	6,212,000	6,212,000
2	1130492	NORTHWEST NATURAL GAS CO	3	28,189.98	3,029,000	3,029,000
3	1116556	MCDOUGAL RICHARD N	2	19,435.91	2,072,920	2,072,920
4	1387182	JOHN FAMILY TRUST	1	15,812.76	569,577	569,577
5	1395860	ZIEMSKI GLENN	1	15,765.28	1,623,153	1,732,440
6	1361481	SYKES BELLA CASA MHP LLC	1	14,089.59	1,428,993	2,093,058
7	1116532	MCDOUGAL FOUNDATION INC	1	13,811.20	1,400,759	2,179,404
8	1391778	WILEY MOUNTAIN INC	2	13,610.54	1,451,620	1,451,620
9	1339067	MCGREGOR HOLDINGS LLC	2	13,437.27	899,870	899,870
10	1206431	PERSON LEONA M	3	13,158.60	1,366,109	1,590,626

The software application we use to process property tax information in Lane County, Ascend, assigns party numbers to each individual listed on an account. When new records are entered or current records are updated, the system checks for an exact match on the name. If an exact match is found, the same party number is assigned. If no exact match is found, a new party number is assigned.



## Top Taxpayers for Tax Year 2012 For Tax District SANTA CLARA RURAL FIRE PROTECTION DIST

Rank	Party Number	TaxPayer Name	# of Parcels	Tax Amount	Assessed Amt	Market Amt
1	1130492	NORTHWEST NATURAL GAS CO	15	57,542.42	6,016,400	6,016,400
2	1044955	DELTA PROPERTY CO	39	42,820.27	4,191,893	6,847,544
3	1044962	DELTA SAND & GRAVEL INC	1	34,098.83	3,623,872	3,623,872
4	1366147	CEDAR TREE MANAGEMENT COMPANY	2	18,247.25	1,912,415	2,419,345
5	1013045	BEAT CLYDE R & NORMA J	12	8,658.78	845,863	1,728,691
6	1112061	MARKER ROBERT EUGENE	1	8,085.92	946,627	1,184,884
7	1156395	SANTA CLARA CHEVRON	2	7,591.74	666,058	1,187,732
8	1423392	CENTURYLINK	8	7,443.10	788,000	788,000
9	1067786	GOSS DARLENE L	1	7,349.04	639,030	1,083,779
10	1154683	RUSH CHARLES	4	6,755.52	657,125	777,854

The software application we use to process property tax information in Lane County, Ascend, assigns party numbers to each individual listed on an account. When new records are entered or current records are updated, the system checks for an exact match on the name. If an exact match is found, the same party number is assigned. If no exact match is found, a new party number is assigned.



## Top Taxpayers for Tax Year 2012 For Tax District SIUSLAW VALLEY FIRE & RESCUE

Rank	Party Number	TaxPayer Name	# of Parcels	Tax Amount	Assessed Amt	Market Amt
1	1030269	CENTRAL LINCOLN PUD	23	221,760.94	20,374,000	20,374,000
2	1225849	FRED MEYER STORES INC	1	101,226.60	7,653,954	11,511,284
3	1395935	SPRUCE PARTNERS LLC	16	89,079.53	6,735,486	8,965,476
4	1411819	CHARTER COMMUNICATIONS	4	83,074.67	6,776,000	10,669,528
5	1155476	SAFEWAY INC STORE #363	1	56,939.45	4,305,310	8,005,667
6	1134039	OREGON PACIFIC BANKING CO	4	54,053.34	4,087,085	5,286,494
7	1404193	CUDDEBACK CO	2	46,442.70	3,521,280	3,717,122
8	1278075	FRED MEYER STORES INC	1	37,907.16	2,946,213	2,946,213
9	1416242	KEOLU PARTNERS LLC	1	37,718.27	2,851,957	3,142,068
10	1402197	DEFREES FAY M	8	36,409.71	2,763,271	4,279,337

The software application we use to process property tax information in Lane County, Ascend, assigns party numbers to each individual listed on an account. When new records are entered or current records are updated, the system checks for an exact match on the name. If an exact match is found, the same party number is assigned. If no exact match is found, a new party number is assigned.



## Top Taxpayers for Tax Year 2012 For Tax District SOUTH LANE COUNTY FIRE & RESCUE

Rank	Party Number	TaxPayer Name	# of Parcels	Tax Amount	Assessed Amt	Market Amt
1	1053068	EMERALD PUD	7	172,992.25	16,573,000	16,573,000
2	1404462	WEYERHAEUSER NR COMPANY	8	151,730.44	16,338,807	16,628,542
3	1130492	NORTHWEST NATURAL GAS CO	9	128,316.10	10,370,000	10,370,000
4	1423392	CENTURYLINK	13	124,973.95	9,094,300	9,094,300
5	1135628	PACIFICORP (PP&L)	13	114,015.82	9,041,000	9,041,000
6	1236746	WAL-MART REAL ESTATE BUSINESS TRUST	1	108,255.86	6,340,355	9,141,488
7	1334690	PLISKA INVESTMENTS LLC	28	95,393.67	6,384,491	9,293,285
8	1271845	VILLAGE GREEN RESORT LLC	3	92,620.34	5,525,855	6,492,208
9	1224783	SPRING INVESTMENTS LLC	1	90,871.30	5,322,172	7,657,073
10	1155475	SAFEWAY INC STORE #1458	3	83,596.03	4,896,072	6,466,115

The software application we use to process property tax information in Lane County, Ascend, assigns party numbers to each individual listed on an account. When new records are entered or current records are updated, the system checks for an exact match on the name. If an exact match is found, the same party number is assigned. If no exact match is found, a new party number is assigned.



## Top Taxpayers for Tax Year 2012 For Tax District SWISSHOME DEADWOOD RURAL FIRE PROTECTION

Rank	Party Number	TaxPayer Name	# of Parcels	Tax Amount	Assessed Amt	Market Amt
1	1281847	DIVERSIFIED WOOD RESOURCES LLC	7	12,661.04	1,242,983	1,285,746
2	1445248	COOS BAY RAILROAD OPERATING COMPANY LLC	2	8,553.73	882,000	882,000
3	1174913	SWISSHOME ENTERPRISES INC	4	7,480.39	665,088	898,751
4	1030269	CENTRAL LINCOLN PUD	4	3,980.15	398,000	398,000
5	1261537	DON WILBUR LIMITED PARTNERSHIP	2	3,837.02	361,213	377,451
6	1141439	PIONEER TELEPHONE COOP	2	3,590.01	366,700	366,700
7	1306272	HARRY HERBERT L & KATHERINE L	1	2,830.18	277,078	277,078
8	1152828	ROLLIN JOHN F & JULIE A	2	2,667.14	240,584	291,289
9	1113303	MARY COE UPCHURCH TRUST	1	2,600.69	243,084	266,627
10	1420439	BANGERT RON & MARCIA	1	2,431.63	231,573	231,573

The software application we use to process property tax information in Lane County, Ascend, assigns party numbers to each individual listed on an account. When new records are entered or current records are updated, the system checks for an exact match on the name. If an exact match is found, the same party number is assigned. If no exact match is found, a new party number is assigned.



## Top Taxpayers for Tax Year 2012 For Tax District UPPER MCKENZIE RURAL FIRE PROTECTION DIS

Rank	Party Number	TaxPayer Name	# of Parcels	Tax Amount	Assessed Amt	Market Amt
1	1401730	LOG CABIN LLC	37	33,212.02	3,256,236	3,468,353
2	1434057	MCKENZIE PROPERTY HOLDINGS LLC	1	31,244.52	3,001,683	4,853,967
3	1193369	WILEY MTN INC	2	20,961.82	2,007,452	2,641,940
4	1365624	HARBICK DARIN & KAIL	2	15,432.09	1,480,445	2,112,125
5	1280702	SOLOMON KATHY D	2	13,200.19	1,268,151	1,970,403
6	1109734	M & C LLC	43	11,262.77	1,091,765	1,646,276
7	1382076	PERKINS RODNEY C	3	8,378.93	785,876	907,595
8	1231215	JUDITH P MURPHY REVOCABLE LIVING TRUST	2	7,555.15	732,171	770,634
9	1423392	CENTURYLINK	3	7,137.73	667,500	667,500
10	1365321	RUGGERI JAMES L & CAROL B	4	7,052.94	696,447	731,519

The software application we use to process property tax information in Lane County, Ascend, assigns party numbers to each individual listed on an account. When new records are entered or current records are updated, the system checks for an exact match on the name. If an exact match is found, the same party number is assigned. If no exact match is found, a new party number is assigned.





## Top Taxpayers for Tax Year 2012 For Tax District WILLAKENZIE RURAL FIRE PROTECTION DIST

Rank	Party Number	TaxPayer Name	# of Parcels	Tax Amount	Assessed Amt	Market Amt
1	1419193	KNIFE RIVER CORPORATION - NORTHWEST	3	37,517.13	2,914,419	3,043,652
2	1386036	ES&GLP	3	33,419.51	2,980,906	3,652,238
3	1313393	PACIFICSOURCE HEALTH PLANS	1	29,914.91	2,761,589	2,761,589
4	1428943	PARKSIDE MHC LLC	2	27,092.22	2,096,386	3,624,725
5	1377062	CPM DEVELOPMENT CORPORATION	5	24,137.68	1,748,381	1,866,346
6	1130492	NORTHWEST NATURAL GAS CO	5	22,767.12	2,042,700	2,042,700
7	1440386	R SPORTS PROPERTIES LLC	1	20,186.76	1,863,536	1,863,536
8	1208420	MUELLER MARY & ENRIQUE RODRIGUEZ	3	19,831.23	1,534,533	2,753,814
9	1024802	BUNKER LLC	5	19,519.48	1,524,681	3,314,729
10	1397608	EUGENE SAND CONSTRUCTION INC	1	11,915.31	1,099,960	1,099,960

The software application we use to process property tax information in Lane County, Ascend, assigns party numbers to each individual listed on an account. When new records are entered or current records are updated, the system checks for an exact match on the name. If an exact match is found, the same party number is assigned. If no exact match is found, a new party number is assigned.



## Top Taxpayers for Tax Year 2012 For Tax District ZUMWALT RURAL FIRE PROTECTION DISTRICT

Rank	Party Number	TaxPayer Name	# of Parcels	Tax Amount	Assessed Amt	Market Amt
1	1369527	TOOLSON KAY L	2	12,461.66	1,021,590	1,762,012
2	1197657	WORK BRIAN T	2	9,250.74	843,915	1,339,562
3	1413411	SCOTT MARJORIE J	2	8,789.98	768,340	1,051,854
4	1175621	TARDIE KIMBERLY C	1	8,507.73	798,901	872,219
5	1034785	COGSWELL CURTIS M & HELEN M	5	8,166.08	748,846	1,189,297
6	1391471	PATRICK PAUL D & FLORENCE SUSAN	1	7,586.18	743,945	1,006,900
7	1055038	EVANS JAMES F & NORMA J	1	6,788.96	671,675	671,675
8	1383037	HART MERLIN R	1	6,648.96	609,493	707,193
9	1353009	KENNEY NICHOLAS L & MICHELLE C	1	6,264.20	619,758	619,758
10	1093275	KAISER HEINZ W ESTATE OF	1	6,106.76	560,281	649,025

The software application we use to process property tax information in Lane County, Ascend, assigns party numbers to each individual listed on an account. When new records are entered or current records are updated, the system checks for an exact match on the name. If an exact match is found, the same party number is assigned. If no exact match is found, a new party number is assigned.



## Top Taxpayers for Tax Year 2012 For Tax District BLACHLY WATER CONTROL DISTRICT

Rank	Party Number	TaxPayer Name	# of Parcels	Tax Amount	Assessed Amt	Market Amt
1	1441006	CROY JEFFREY F	3	5,110.66	290,651	338,222
2	1425799	EAGLE COVE PROPERTIES LLC	5	3,331.24	352,742	474,231
3	1090371	JOHNSON DAVID ALAN & JANET M	1	3,245.78	322,570	335,697
4	1438651	CARLSON DAVID Q	1	2,895.30	267,999	347,764
5	1116544	MCDOUGAL NORMAN N	5	2,831.04	252,753	414,565
6	1141439	PIONEER TELEPHONE COOP	2	2,781.18	282,100	282,100
7	1432352	OBERLANDER LAKE HOUSE LLC	1	2,739.77	277,901	277,901
8	1386233	HATCH DEBBIE LYNN & JEFFREY	4	2,714.52	273,261	291,805
9	1361296	KEYSTONE RANCH & DAIRY LLC	4	2,660.72	252,051	536,348
10	1093275	KAISER HEINZ W ESTATE OF	2	2,626.36	246,898	403,708

The software application we use to process property tax information in Lane County, Ascend, assigns party numbers to each individual listed on an account. When new records are entered or current records are updated, the system checks for an exact match on the name. If an exact match is found, the same party number is assigned. If no exact match is found, a new party number is assigned.





## Top Taxpayers for Tax Year 2012 For Tax District BLUE RIVER WATER DISTRICT

Rank	Party Number	TaxPayer Name	# of Parcels	Tax Amount	Assessed Amt	Market Amt
1	1423392	CENTURYLINK	2	6,229.21	575,500	575,500
2	1407899	EARTH QUEST PARTNERS LLC	1	5,970.53	525,677	846,957
3	1337789	BOYD CLAUDIA	2	5,681.44	488,557	665,807
4	1422609	COSGROVE SUSAN F	1	5,300.80	483,606	483,606
5	1367021	SPADYS ACRES LLC	5	4,755.20	411,989	582,368
6	1446302	ROBSON CLAYTON W	1	4,481.62	407,924	407,924
7	1317687	PARKER CHARLES W	1	3,902.34	337,749	387,069
8	1432146	FIRESTONE MERRICK B	3	3,864.65	355,760	394,221
9	1416623	CASAD ANTHONY M & JUDITH M	2	3,690.03	339,985	365,329
10	1252519	EWONIUK RICHARD M & TERESA M	2	3,594.52	321,711	330,927

The software application we use to process property tax information in Lane County, Ascend, assigns party numbers to each individual listed on an account. When new records are entered or current records are updated, the system checks for an exact match on the name. If an exact match is found, the same party number is assigned. If no exact match is found, a new party number is assigned.





## Top Taxpayers for Tax Year 2012 For Tax District DEARBORN WATER CONTROL DISTRICT

Rank	Party Number	TaxPayer Name	# of Parcels	Tax Amount	Assessed Amt	Market Amt
1	1350090	SPENGLER MICHAEL & JENNIFER	1	4,903.26	214,911	278,729
2	1172559	STRAUCH FRITZ V TE	1	4,847.69	466,447	501,484
3	1291974	FLAGG WILLIAM E & KIMBERLY R	2	4,749.49	200,326	260,144
4	1309975	LADD JERRY & DARLENE	3	4,712.25	464,579	561,823
5	1113257	MARX CRAIG	1	4,454.61	171,809	209,507
6	1262730	ROBERTS DARRELL O & JOYCE A	1	3,136.80	294,990	350,496
7	1222413	MOSELEY GERARD F	1	3,133.44	44,883	104,795
8	1169766	STANTON DELMAR D TE	1	2,531.26	236,815	278,364
9	1172558	STRAUCH FRITZ V TE	1	2,231.02	207,971	264,796
10	1375858	BOE STEPHEN L & JERI J	1	1,382.93	132,859	174,527

The software application we use to process property tax information in Lane County, Ascend, assigns party numbers to each individual listed on an account. When new records are entered or current records are updated, the system checks for an exact match on the name. If an exact match is found, the same party number is assigned. If no exact match is found, a new party number is assigned.



## Top Taxpayers for Tax Year 2012 For Tax District GLENWOOD WATER DISTRICT

Rank	Party Number	TaxPayer Name	# of Parcels	Tax Amount	Assessed Amt	Market Amt
1	1126862	MYRMO & SONS INC	2	49,849.02	3,450,690	3,450,690
2	1193668	WILLAMETTE GRAYSTONE INC	7	45,505.96	3,071,053	3,842,614
3	1163994	WASTE CONNECTIONS INC	1	43,747.40	3,028,319	3,028,319
4	1401779	EUGENE MOBILE VILLAGE LLC	10	38,991.25	2,467,452	3,180,876
5	1164082	SIX SAC SELF-STORAGE CORP	4	38,222.65	2,387,975	3,693,263
6	1224152	ROTH & ROTH DBA	5	24,102.40	1,531,679	2,635,130
7	1273631	GREEN VALLEY ENDEAVORS LLC	15	23,751.99	1,487,658	3,825,780
8	1253438	KAROTKO LLC	5	20,929.77	1,307,596	2,670,906
9	1268449	RIVERSIDE MOBILE HOME COURT LLC	1	19,989.13	1,248,829	2,153,543
10	1072606	HAMILTON CONSTRUCTION CO INC	1	18,336.84	1,269,328	1,269,328

The software application we use to process property tax information in Lane County, Ascend, assigns party numbers to each individual listed on an account. When new records are entered or current records are updated, the system checks for an exact match on the name. If an exact match is found, the same party number is assigned. If no exact match is found, a new party number is assigned.





## Top Taxpayers for Tax Year 2012 For Tax District HECETA WATER DISTRICT

Rank	Party Number	TaxPayer Name	# of Parcels	Tax Amount	Assessed Amt	Market Amt
1	1030269	CENTRAL LINCOLN PUD	4	38,055.38	3,605,000	3,605,000
2	1077022	HECETA LAKE JOINT VENTURE	45	27,280.35	2,846,003	2,900,816
3	1000328	A & P DEVELOPMENT CORP	2	23,486.34	2,212,741	3,366,840
4	1349615	FLORENCE 2 LLC	28	18,683.75	1,486,355	1,517,074
5	1064135	GEHRING ROBERT C TE	9	11,461.86	1,089,234	1,660,680
6	1076393	HAYES GARY W & MARIE L	3	10,051.30	941,486	1,541,826
7	1393270	MERCER LAKE RESORT LLC	1	9,631.27	903,707	1,311,828
8	1396856	MCGINNIS MICHAEL R	1	9,060.05	855,998	1,510,493
9	1226308	OLSON RICHARD A	8	8,665.99	846,574	991,754
10	1059375	FOGLIO GARY	4	8,350.18	809,983	1,095,111

The software application we use to process property tax information in Lane County, Ascend, assigns party numbers to each individual listed on an account. When new records are entered or current records are updated, the system checks for an exact match on the name. If an exact match is found, the same party number is assigned. If no exact match is found, a new party number is assigned.



## Top Taxpayers for Tax Year 2012 For Tax District JUNCTION CITY WATER CONTROL DISTRICT

Rank	Party Number	TaxPayer Name	# of Parcels	Tax Amount	Assessed Amt	Market Amt
1	1160801	SFPP LP	21	316,290.02	29,480,332	30,074,068
2	1160295	SENECA SAWMILL CO	12	244,353.34	22,995,533	23,889,072
3	1426043	HEARTHSIDE FOOD SOLUTIONS LLC	3	203,663.02	18,136,460	18,136,460
4	1225856	AIRPORT INDUSTRIAL PROPERTIES LLC	5	169,645.34	10,041,388	10,779,626
5	1382435	GEORGIA PACIFIC CHEMICALS LLC	2	101,600.26	9,548,448	9,548,448
6	1402532	PETERSON PACIFIC CORP	3	100,282.51	9,346,431	10,158,860
7	1433725	NORTHWEST HARDWOODS INC	8	99,831.25	9,332,617	9,754,481
8	1130492	NORTHWEST NATURAL GAS CO	19	87,942.19	8,866,600	8,866,600
9	1053068	EMERALD PUD	11	85,046.98	9,011,000	9,011,000
10	1116746	MCFARLAND L D CO	3	83,528.29	7,850,034	7,850,034

The software application we use to process property tax information in Lane County, Ascend, assigns party numbers to each individual listed on an account. When new records are entered or current records are updated, the system checks for an exact match on the name. If an exact match is found, the same party number is assigned. If no exact match is found, a new party number is assigned.





## Top Taxpayers for Tax Year 2012 For Tax District MAPLETON WATER DISTRICT

Rank	Party Number	TaxPayer Name	# of Parcels	Tax Amount	Assessed Amt	Market Amt
1	1042502	DAVIDSON INDUSTRIES INC	14	11,774.35	1,127,531	1,656,874
2	1030269	CENTRAL LINCOLN PUD	5	10,177.59	1,020,000	1,020,000
3	1423392	CENTURYLINK	4	7,429.28	736,100	736,100
4	1261320	LACKEY WILLIAM E & FLEETA M	1	3,619.10	356,347	356,347
5	1360066	SCHMIDT MARK	1	3,606.60	336,024	361,555
6	1411819	CHARTER COMMUNICATIONS	1	3,350.74	323,000	508,598
7	1013247	BECK DONALD G & DEBRA K	3	3,338.73	324,442	399,825
8	1260045	SWEDBERG RANDALL W & CHERYL M	2	3,197.41	296,278	468,107
9	1060527	FOX PAULINE N TE	4	3,072.98	319,214	376,609
10	1417038	MCCASLIN ETTA MAE	3	2,958.89	287,769	306,623

The software application we use to process property tax information in Lane County, Ascend, assigns party numbers to each individual listed on an account. When new records are entered or current records are updated, the system checks for an exact match on the name. If an exact match is found, the same party number is assigned. If no exact match is found, a new party number is assigned.

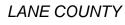




## Top Taxpayers for Tax Year 2012 For Tax District MARCOLA WATER DISTRICT

Rank	Party Number	TaxPayer Name	# of Parcels	Tax Amount	Assessed Amt	Market Amt
1	1338357	GREEN FRIEDA G	10	5,385.52	530,852	965,059
2	1369240	SOUTH COUNTY INVESTMENTS LLC	12	5,330.74	691,849	801,804
3	1397568	PROPP GLORIA ABBOTT	7	4,173.33	460,422	494,186
4	1423392	CENTURYLINK	4	4,117.01	456,900	456,900
5	1128513	NEU CHERYL	4	3,779.13	403,072	483,931
6	1053068	EMERALD PUD	3	3,114.77	350,000	350,000
7	1301692	PJ3 LLC	1	3,054.86	322,822	390,492
8	1162130	SHIELDS LELAND L & DELLA R	2	2,777.68	266,024	381,075
9	1385075	SYBRANT SHANNON & ALENE	1	2,524.68	266,795	303,271
10	1360665	DAHMS DAVID & ANGIE	2	2,504.22	270,343	441,145

The software application we use to process property tax information in Lane County, Ascend, assigns party numbers to each individual listed on an account. When new records are entered or current records are updated, the system checks for an exact match on the name. If an exact match is found, the same party number is assigned. If no exact match is found, a new party number is assigned.





## Top Taxpayers for Tax Year 2012 For Tax District MCKENZIE PALISADES WATER SUPPLY CORP

Rank	Party Number	TaxPayer Name	# of Parcels	Tax Amount	Assessed Amt	Market Amt
1	1068141	GRAFTON ROBERT D SR	1	4,678.00	402,755	430,771
2	1209107	CALAVAN JEFFREY E & JOANN S	1	4,456.01	377,241	422,892
3	1248487	WOODS KENNETH & SHARON	1	4,214.30	356,469	396,866
4	1153517	ROSES CARMA	1	4,120.58	353,681	379,183
5	1016695	BIRSKOVICH STEPHEN F TE	1	3,812.68	330,045	346,452
6	1293764	BENNETT JOHN R & GEIDER LUELLA R	1	3,641.80	319,389	325,284
7	1423186	SHERMAN DANIEL & USHA	1	3,473.77	292,830	325,469
8	1002109	ABBLETT DONALD R & LINDA J	1	3,450.16	295,734	315,826
9	1424441	THOMSON ROBERT PETER	1	3,359.60	283,019	339,075
10	1300173	STEVENS JOHN K	2	3,349.80	285,508	308,235

The software application we use to process property tax information in Lane County, Ascend, assigns party numbers to each individual listed on an account. When new records are entered or current records are updated, the system checks for an exact match on the name. If an exact match is found, the same party number is assigned. If no exact match is found, a new party number is assigned.





## Top Taxpayers for Tax Year 2012 For Tax District RAINBOW WATER & FIRE DISTRICT

Rank	Party Number	TaxPayer Name	# of Parcels	Tax Amount	Assessed Amt	Market Amt
1	1130492	NORTHWEST NATURAL GAS CO	4	40,084.26	3,281,000	3,281,000
2	1430648	KOENIG THOMAS W	18	32,128.62	2,319,239	2,985,537
3	1413559	BRASHNYK GREGORY JR	4	10,132.98	830,674	941,749
4	1044085	DEAN JOHN J & SANDRA G	2	8,665.24	537,486	641,063
5	1022460	BRONDEL DIANNE K	3	7,014.53	506,351	557,777
6	1395017	PHILPOTT JEFFREY L	3	6,993.63	504,842	648,106
7	1433588	JOHNSON SHANE CURTIS	2	6,621.82	545,584	560,865
8	1157268	SCHACHNER LINDA L	1	6,015.96	449,973	449,973
9	1332786	LEWELLEN DONALD E & MARJORIE C	3	5,830.13	443,188	480,649
10	1334745	BEDORTHA PAUL M & LISA M	1	5,383.47	473,804	473,804

The software application we use to process property tax information in Lane County, Ascend, assigns party numbers to each individual listed on an account. When new records are entered or current records are updated, the system checks for an exact match on the name. If an exact match is found, the same party number is assigned. If no exact match is found, a new party number is assigned.



## Top Taxpayers for Tax Year 2012 For Tax District RIVER ROAD WATER CONTROL SUBDISTRICT 1

Rank	Party Number	TaxPayer Name	# of Parcels	Tax Amount	Assessed Amt	Market Amt
1	1411830	COMCAST CORPORATION	1	26,033.48	2,768,400	4,107,881
2	1053068	EMERALD PUD	5	18,764.22	2,111,000	2,111,000
3	1078106	HENDERSON RANDY R & PAMELA J	2	10,303.16	1,095,637	1,905,460
4	1108622	LPF LAND CO LLC	4	7,103.01	728,418	1,381,950
5	1130492	NORTHWEST NATURAL GAS CO	4	4,305.79	500,100	500,100
6	1292209	AVAKIAN QUARREN	1	4,195.55	459,721	604,484
7	1351431	SANDERS ROYAL T III & ANN IRENE	1	3,963.73	435,722	444,072
8	1097721	KLOSTER WILLIAM C & MARIAN	4	3,879.02	412,495	1,133,243
9	1400194	VERIZON COMMUNICATIONS	1	3,864.17	429,300	429,300
10	1433372	WOOBE CHARLES G & TAMERA S	1	3,665.16	407,190	407,190

The software application we use to process property tax information in Lane County, Ascend, assigns party numbers to each individual listed on an account. When new records are entered or current records are updated, the system checks for an exact match on the name. If an exact match is found, the same party number is assigned. If no exact match is found, a new party number is assigned.





## Top Taxpayers for Tax Year 2012 For Tax District RIVER ROAD WATER DISTRICT

Rank	Party Number	TaxPayer Name	# of Parcels	Tax Amount	Assessed Amt	Market Amt
1	1423392	CENTURYLINK	3	73,445.59	5,394,300	5,394,300
2	1130492	NORTHWEST NATURAL GAS CO	3	59,895.07	4,396,700	4,396,700
3	1034985	COLE DAVID N	9	38,888.86	2,477,189	3,970,256
4	1437642	SHEPARD INVESTMENT GROUP LLC	10	22,052.81	1,606,481	1,644,839
5	1150852	RIVER ROAD PROPERTIES LLC	1	15,749.85	1,003,252	1,820,520
6	1182501	TUSKI BRIAN J	6	14,180.29	996,861	1,229,142
7	1182510	TUSKI LARRY D	6	13,765.18	972,917	1,078,726
8	1108900	LUJAN MARIA A & MELCHOR	4	11,225.00	715,023	1,307,782
9	1247495	PACIFIC WONDERLAND INVESTMENTS LLC	1	8,693.32	553,757	989,888
10	1074036	HARDWICK CLAUDIA	4	8,381.72	615,942	615,942

The software application we use to process property tax information in Lane County, Ascend, assigns party numbers to each individual listed on an account. When new records are entered or current records are updated, the system checks for an exact match on the name. If an exact match is found, the same party number is assigned. If no exact match is found, a new party number is assigned.





## Top Taxpayers for Tax Year 2012 For Tax District ROW RIVER WATER DISTRICT

Rank	Party Number	TaxPayer Name	# of Parcels	Tax Amount	Assessed Amt	Market Amt
1	1364498	CARTER KELLY J FIX	1	4,290.77	478,325	589,568
2	1305642	BAUMAN VALERIE L	2	3,343.23	384,573	393,220
3	1058105	GROVE CHRISTIAN SERVICE CORP	1	3,172.67	404,588	1,148,958
4	1112769	MARTIN GARY A & CAROLE L	3	3,073.21	330,582	657,427
5	1160786	SEYMOUR JOHN F & SHERRIE L	1	3,023.05	335,638	374,108
6	1312073	EDMUNDS LEANNA	2	3,012.61	347,144	384,906
7	1115167	MCCAMMON WILLIAMS MANON	1	2,669.52	316,070	316,070
8	1252619	ALSTATT OTTO & FLORENCE	1	2,658.34	314,713	314,713
9	1141543	PITCHER AUSTIN M	7	2,616.89	266,677	801,803
10	1185022	VELTIN RUTH E TE	1	2,535.62	299,811	299,811

The software application we use to process property tax information in Lane County, Ascend, assigns party numbers to each individual listed on an account. When new records are entered or current records are updated, the system checks for an exact match on the name. If an exact match is found, the same party number is assigned. If no exact match is found, a new party number is assigned.

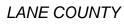




## Top Taxpayers for Tax Year 2012 For Tax District SANTA CLARA WATER DISTRICT

Rank	Party Number	TaxPayer Name	# of Parcels	Tax Amount	Assessed Amt	Market Amt
1	1130492	NORTHWEST NATURAL GAS CO	12	67,857.01	6,976,000	6,976,000
2	1366147	CEDAR TREE MANAGEMENT COMPANY	2	18,247.25	1,912,415	2,419,345
3	1031930	CHITTIM BRIAN J	4	7,663.39	710,447	722,379
4	1156395	SANTA CLARA CHEVRON	2	7,591.74	666,058	1,187,732
5	1423392	CENTURYLINK	6	7,586.96	797,300	797,300
6	1067786	GOSS DARLENE L	1	7,349.04	639,030	1,083,779
7	1059947	FORTNER HERBERT G & JANICE	2	6,768.84	243,358	302,180
8	1154683	RUSH CHARLES	4	6,755.52	657,125	777,854
9	1044955	DELTA PROPERTY CO	11	5,738.51	548,596	756,784
10	1145614	R & G PROPERTIES	2	5,675.72	549,497	722,344

The software application we use to process property tax information in Lane County, Ascend, assigns party numbers to each individual listed on an account. When new records are entered or current records are updated, the system checks for an exact match on the name. If an exact match is found, the same party number is assigned. If no exact match is found, a new party number is assigned.





### Top Taxpayers for Tax Year 2012 For Tax District SHANGRI LA WATER DISTRICT

Rank	Party Number	TaxPayer Name	# of Parcels	Tax Amount	Assessed Amt	Market Amt
1	1375261	COSTAR GARRISON III & JANICE B	1	5,956.01	503,300	503,300
2	1407002	HULL GORDON	1	5,458.10	453,890	469,947
3	1164467	SLATE JAMES L & VIRGINIA C	1	4,624.77	388,626	390,766
4	1327527	GASEN RICHARD C	1	4,234.07	356,153	356,153
5	1350422	NESBERG ROSIL A & EILEEN J	2	4,232.11	361,649	361,649
6	1259552	MILLIMAN JOANN TE	1	4,074.64	342,530	342,530
7	1154109	ROWE TAMMY K	1	4,013.09	342,931	342,931
8	1127379	NAUTA GARY L & CHARLENE A	1	4,009.49	331,448	344,358
9	1081205	HOFF DENNIS D & CONNIE J	1	3,808.21	312,053	330,096
10	1022490	BROOKE DOUGLAS R	1	3,734.20	306,439	350,486

The software application we use to process property tax information in Lane County, Ascend, assigns party numbers to each individual listed on an account. When new records are entered or current records are updated, the system checks for an exact match on the name. If an exact match is found, the same party number is assigned. If no exact match is found, a new party number is assigned.



### Top Taxpayers for Tax Year 2012 For Tax District BLUE RIVER PARK AND RECREATION DIST

Rank	Party Number	TaxPayer Name	# of Parcels	Tax Amount	Assessed Amt	Market Amt
1	1423392	CENTURYLINK	2	6,229.21	575,500	575,500
2	1407899	EARTH QUEST PARTNERS LLC	1	5,970.53	525,677	846,957
3	1337789	BOYD CLAUDIA	2	5,681.44	488,557	665,807
4	1422609	COSGROVE SUSAN F	1	5,300.80	483,606	483,606
5	1367021	SPADYS ACRES LLC	5	4,755.20	411,989	582,368
6	1446302	ROBSON CLAYTON W	1	4,481.62	407,924	407,924
7	1317687	PARKER CHARLES W	1	3,902.34	337,749	387,069
8	1432146	FIRESTONE MERRICK B	3	3,864.65	355,760	394,221
9	1416623	CASAD ANTHONY M & JUDITH M	2	3,690.03	339,985	365,329
10	1252519	EWONIUK RICHARD M & TERESA M	2	3,594.52	321,711	330,927

The software application we use to process property tax information in Lane County, Ascend, assigns party numbers to each individual listed on an account. When new records are entered or current records are updated, the system checks for an exact match on the name. If an exact match is found, the same party number is assigned. If no exact match is found, a new party number is assigned.




# LANE COUNTY

### Top Taxpayers for Tax Year 2012 For Tax District CENTRAL LINCOLN PUD

Rank	Party Number	TaxPayer Name	# of Parcels	Tax Amount	Assessed Amt	Market Amt
1	1030269	CENTRAL LINCOLN PUD	40	250,396.08	23,398,000	23,398,000
2	1225849	FRED MEYER STORES INC	1	101,226.60	7,653,954	11,511,284
3	1411819	CHARTER COMMUNICATIONS	6	89,776.15	7,422,000	11,686,724
4	1395935	SPRUCE PARTNERS LLC	16	89,079.53	6,735,486	8,965,476
5	1408114	COLUMBIA STATE BANK	110	62,684.68	5,000,056	5,670,027
6	1416797	ON PAR PROPERTIES LLC	78	61,781.99	4,946,086	7,918,008
7	1155476	SAFEWAY INC STORE #363	1	56,939.45	4,305,310	8,005,667
8	1134039	OREGON PACIFIC BANKING CO	4	54,053.34	4,087,085	5,286,494
9	1404193	CUDDEBACK CO	2	46,442.70	3,521,280	3,717,122
10	1042502	DAVIDSON INDUSTRIES INC	86	45,207.76	4,505,329	10,289,624

The software application we use to process property tax information in Lane County, Ascend, assigns party numbers to each individual listed on an account. When new records are entered or current records are updated, the system checks for an exact match on the name. If an exact match is found, the same party number is assigned. If no exact match is found, a new party number is assigned.





### Top Taxpayers for Tax Year 2012 For Tax District COBURG URBAN RENEWAL DISTRICT

Rank	Party Number	TaxPayer Name	# of Parcels	Tax Amount	Assessed Amt	Market Amt
1	1263924	4710 LLC	4	534,610.26	38,081,180	38,081,180
2	1158345	SCHOELLHORN ENTERPRISES INC	4	110,177.82	7,486,276	8,502,320
3	1317494	GEORGIA 01 LLC	2	58,956.50	4,161,332	4,653,823
4	1284376	COBURG 5 LLC	6	52,596.24	3,464,382	7,669,590
5	1114725	MBM GROUP LLC	11	49,759.29	3,278,287	6,837,310
6	1415181	MONACO RV LLC	1	48,909.99	3,483,940	3,483,940
7	1259581	PAUL D WILLIAMS LLC	4	37,399.19	2,463,391	5,824,451
8	1181338	TRIAD MACHINERY INC	3	34,507.97	2,338,431	4,164,111
9	1441729	MT VERNON SEAFOODS LLC	8	32,158.45	2,118,197	5,722,279
10	1428536	PACIFIC DETROIT REALTY LLC	1	25,647.00	1,689,303	2,964,342

The software application we use to process property tax information in Lane County, Ascend, assigns party numbers to each individual listed on an account. When new records are entered or current records are updated, the system checks for an exact match on the name. If an exact match is found, the same party number is assigned. If no exact match is found, a new party number is assigned.



### Top Taxpayers for Tax Year 2012 For Tax District DEXTER SANITARY DISTRICT

Rank	Party Number	TaxPayer Name	# of Parcels	Tax Amount	Assessed Amt	Market Amt
1	1437642	SHEPARD INVESTMENT GROUP LLC	1	7,361.51	689,810	999,810
2	1221384	WEBB LOUIS M JR & LINDA V	1	3,835.42	359,398	611,865
3	1121377	MILLER MICHAEL P	7	3,700.11	360,969	380,833
4	1189388	WEBB LOUIS M JR & LINDA V	2	3,527.17	330,535	482,239
5	1053068	EMERALD PUD	1	3,413.01	335,000	335,000
6	1304708	ROY & JEANNE GOOD JOINT REVOCABLE LIV TR	1	3,265.27	306,652	334,865
7	1097535	KLEST JOHN J & SHEILA M	2	3,178.85	184,416	301,419
8	1293475	MURPHY JENI J & TIMOTHY W	1	3,167.73	302,903	319,247
9	1324299	HUFFMAN ROBERT D	2	2,932.41	274,781	327,288
10	1037772	CORP MARJORIE M	2	2,930.71	187,415	209,850

The software application we use to process property tax information in Lane County, Ascend, assigns party numbers to each individual listed on an account. When new records are entered or current records are updated, the system checks for an exact match on the name. If an exact match is found, the same party number is assigned. If no exact match is found, a new party number is assigned.



# LANE COUNTY COUNTY

### Top Taxpayers for Tax Year 2012 For Tax District EMERALD PEOPLES UTILITY DISTRICT

Rank	Party Number	TaxPayer Name	# of Parcels	Tax Amount	Assessed Amt	Market Amt
1	1053068	EMERALD PUD	83	721,606.25	72,344,000	72,344,000
2	1263924	4710 LLC	4	534,610.26	38,081,180	38,081,180
3	1253045	WEYERHAEUSER COMPANY	413	246,665.52	29,368,207	57,831,931
4	1130492	NORTHWEST NATURAL GAS CO	38	209,022.99	20,582,500	20,582,500
5	1404462	WEYERHAEUSER NR COMPANY	8	151,730.44	16,338,807	16,628,542
6	1358980	DUBLIN INVESTMENTS LLC	2	134,975.09	7,597,040	7,767,869
7	1208942	JOHNSON CRUSHERS INTERNATIONAL INC	6	131,217.36	13,295,223	13,493,042
8	1435198	SENECA NOTI LLC	18	114,495.99	9,334,445	9,776,598
9	1158345	SCHOELLHORN ENTERPRISES INC	4	110,177.82	7,486,276	8,502,320
10	1427463	LEE RONALD E	5	106,851.43	7,233,581	7,983,967

The software application we use to process property tax information in Lane County, Ascend, assigns party numbers to each individual listed on an account. When new records are entered or current records are updated, the system checks for an exact match on the name. If an exact match is found, the same party number is assigned. If no exact match is found, a new party number is assigned.



### Top Taxpayers for Tax Year 2012 For Tax District EUGENE URBAN RENEWAL DOWNTOWN

Rank	Party Number	TaxPayer Name	# of Parcels	Tax Amount	Assessed Amt	Market Amt
1	1411830	COMCAST CORPORATION	1	1,947,384.46	108,224,100	160,587,967
2	1359672	VALLEY RIVER CENTER	13	1,731,105.75	106,139,760	124,700,886
3	1400194	VERIZON COMMUNICATIONS	5	950,952.92	58,079,900	58,079,900
4	1437642	SHEPARD INVESTMENT GROUP LLC	82	927,913.83	53,042,029	76,903,308
5	1230342	MCKAY INVESTMENT COMPANY LLC	7	906,498.93	52,682,812	80,490,771
6	1440999	REAL PROPERTY INVESTORS LLC	6	676,634.65	42,152,726	44,031,511
7	1312855	CHASE VILLAGE LLC	3	637,497.39	35,428,331	52,591,189
8	1122943	MOLECULAR PROBES INC	9	611,875.12	37,723,795	39,372,275
9	1423392	CENTURYLINK	6	606,648.19	37,855,400	37,855,400
10	1130492	NORTHWEST NATURAL GAS CO	8	493,945.90	30,699,400	30,699,400

The software application we use to process property tax information in Lane County, Ascend, assigns party numbers to each individual listed on an account. When new records are entered or current records are updated, the system checks for an exact match on the name. If an exact match is found, the same party number is assigned. If no exact match is found, a new party number is assigned.



### Top Taxpayers for Tax Year 2012 For Tax District FERN RIDGE LIBRARY DISTRICT

Rank	Party Number	TaxPayer Name	# of Parcels	Tax Amount	Assessed Amt	Market Amt
1	1358980	DUBLIN INVESTMENTS LLC	2	134,975.09	7,597,040	7,767,869
2	1440461	OXBOW TIMBER I LLC	122	107,562.87	10,581,144	17,678,919
3	1382259	ATR LAND LLC	35	95,168.70	5,298,172	8,747,592
4	1435198	SENECA NOTI LLC	17	88,443.60	7,777,629	8,219,782
5	1053068	EMERALD PUD	9	79,855.86	6,312,000	6,312,000
6	1334741	SHALIMAR MOBILE HOME PARK LLC	2	39,968.52	2,182,951	3,547,121
7	1057190	FERN RIDGE SHORES LLC	3	35,641.44	2,986,604	4,299,218
8	1433067	HOLTE ARDIS	2	33,553.28	1,839,519	2,275,039
9	1328239	TIMBERLINE PROPERTY INVESTMENTS LLC	6	33,343.82	1,821,131	2,178,848
10	1301093	HAMMER-VENETA LLC	1	31,551.87	1,723,261	3,362,757

The software application we use to process property tax information in Lane County, Ascend, assigns party numbers to each individual listed on an account. When new records are entered or current records are updated, the system checks for an exact match on the name. If an exact match is found, the same party number is assigned. If no exact match is found, a new party number is assigned.



## L

#### Top Taxpayers for Tax Year 2012 For Tax District LANE COUNTY

Rank	Party Number	TaxPayer Name	# of Parcels	Tax Amount	Assessed Amt	Market Amt
1	1400229	IP EAT THREE LLC	23	3,770,391.30	225,962,099	227,423,714
2	1411830	COMCAST CORPORATION	8	2,602,778.51	147,874,300	219,422,783
3	1359672	VALLEY RIVER CENTER	13	1,731,105.75	106,139,760	124,700,886
4	1175003	SYMANTEC CORPORATION	3	1,497,535.30	86,747,813	88,111,987
5	1437642	SHEPARD INVESTMENT GROUP LLC	247	1,439,540.14	84,305,700	118,507,742
6	1130492	NORTHWEST NATURAL GAS CO	100	1,208,502.66	90,592,000	90,592,000
7	1423392	CENTURYLINK	183	1,177,825.84	79,190,700	79,190,700
8	1400194	VERIZON COMMUNICATIONS	53	1,114,787.23	72,462,800	72,462,800
9	1063845	GATEWAY MALL PARTNERS	5	1,083,423.79	63,219,398	87,047,019
10	1253045	WEYERHAEUSER COMPANY	1492	1,062,612.05	125,827,365	224,339,770

The software application we use to process property tax information in Lane County, Ascend, assigns party numbers to each individual listed on an account. When new records are entered or current records are updated, the system checks for an exact match on the name. If an exact match is found, the same party number is assigned. If no exact match is found, a new party number is assigned.



#### Top Taxpayers for Tax Year 2012 For Tax District LANE LIBRARY DISTRICT

Rank	Party Number	TaxPayer Name	# of Parcels	Tax Amount	Assessed Amt	Market Amt
1	1334690	PLISKA INVESTMENTS LLC	28	95,393.67	6,384,491	9,293,285
2	1423392	CENTURYLINK	6	85,138.22	6,404,000	6,404,000
3	1053068	EMERALD PUD	4	62,638.45	5,121,000	5,121,000
4	1262906	VALLEY DEVELOPMENT LLC	47	50,871.52	3,392,564	4,126,917
5	1130492	NORTHWEST NATURAL GAS CO	5	48,099.60	3,740,500	3,740,500
6	1130507	NORTHWEST PIPELINE CORP	3	44,747.15	3,482,300	3,482,300
7	1135628	PACIFICORP (PP&L)	6	42,597.82	3,497,000	3,497,000
8	1224388	MALK LLC	4	36,874.16	2,459,097	5,147,484
9	1060094	FOSTER FOODS OF OREGON INC	5	36,127.50	3,041,250	3,152,290
10	1316983	SAFARI ENTERPRISES INC	2	35,750.66	2,384,172	4,661,835

The software application we use to process property tax information in Lane County, Ascend, assigns party numbers to each individual listed on an account. When new records are entered or current records are updated, the system checks for an exact match on the name. If an exact match is found, the same party number is assigned. If no exact match is found, a new party number is assigned.



### Top Taxpayers for Tax Year 2012 For Tax District LEBLEU SPECIAL ROAD DISTRICT

Rank	Party Number	TaxPayer Name	# of Parcels	Tax Amount	Assessed Amt	Market Amt
1	1241898	KING EDWARD JAMES	3	5,583.76	557,092	873,556
2	1246857	HEDBERG CONSTANCE A & LAWRENCE E	1	3,940.71	403,949	463,686
3	1008628	AUSTIN DOUGLAS J	2	3,661.00	321,300	417,006
4	1239504	WILHARDT LIESL K	2	3,026.21	309,090	365,807
5	1231004	LACEFIELD WILLIAM R & PATRICIA E	2	2,890.41	252,310	354,636
6	1266072	CARTER RICHARD	2	2,609.38	255,197	356,783
7	1444593	CARPENTER GLEN & FRITZ SANDRA M	2	2,502.93	220,736	428,898
8	1155925	SAMSELL ANN GROVE	1	2,464.05	202,496	337,883
9	1409358	NATHAN & ROBIN PHILIPS FAMILY TRUST	1	2,401.94	225,066	253,308
10	1079525	HICKS TED G & MARGARET A	2	2,239.99	191,070	256,614

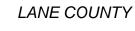
The software application we use to process property tax information in Lane County, Ascend, assigns party numbers to each individual listed on an account. When new records are entered or current records are updated, the system checks for an exact match on the name. If an exact match is found, the same party number is assigned. If no exact match is found, a new party number is assigned.



### Top Taxpayers for Tax Year 2012 For Tax District PORT OF SIUSLAW

Rank	Party Number	TaxPayer Name	# of Parcels	Tax Amount	Assessed Amt	Market Amt
1	1030269	CENTRAL LINCOLN PUD	46	257,998.88	24,221,000	24,221,000
2	1440461	OXBOW TIMBER I LLC	305	219,230.62	23,369,193	38,840,644
3	1245202	KING ESTATE WINERY LIMITED PRTSHP 99%	7	111,159.81	15,664,602	18,198,375
4	1225849	FRED MEYER STORES INC	1	101,226.60	7,653,954	11,511,284
5	1253045	WEYERHAEUSER COMPANY	188	95,961.44	11,163,226	21,220,715
6	1411819	CHARTER COMMUNICATIONS	6	89,776.15	7,422,000	11,686,724
7	1395935	SPRUCE PARTNERS LLC	16	89,079.53	6,735,486	8,965,476
8	1408114	COLUMBIA STATE BANK	110	62,684.68	5,000,056	5,670,027
9	1416797	ON PAR PROPERTIES LLC	78	61,781.99	4,946,086	7,918,008
10	1445248	COOS BAY RAILROAD OPERATING COMPANY LLC	11	61,710.72	6,824,000	6,824,000

The software application we use to process property tax information in Lane County, Ascend, assigns party numbers to each individual listed on an account. When new records are entered or current records are updated, the system checks for an exact match on the name. If an exact match is found, the same party number is assigned. If no exact match is found, a new party number is assigned.





### Top Taxpayers for Tax Year 2012 For Tax District RIVER ROAD PARK & RECREATION DISTRICT

Rank	Party Number	TaxPayer Name	# of Parcels	Tax Amount	Assessed Amt	Market Amt
1	1423392	CENTURYLINK	4	73,582.39	5,404,600	5,404,600
2	1130492	NORTHWEST NATURAL GAS CO	5	63,557.61	4,671,700	4,671,700
3	1034985	COLE DAVID N	9	38,888.86	2,477,189	3,970,256
4	1437642	SHEPARD INVESTMENT GROUP LLC	10	22,052.81	1,606,481	1,644,839
5	1150852	RIVER ROAD PROPERTIES LLC	1	15,749.85	1,003,252	1,820,520
6	1182501	TUSKI BRIAN J	6	14,180.29	996,861	1,229,142
7	1182510	TUSKI LARRY D	6	13,765.18	972,917	1,078,726
8	1108900	LUJAN MARIA A & MELCHOR	4	11,225.00	715,023	1,307,782
9	1247495	PACIFIC WONDERLAND INVESTMENTS LLC	1	8,693.32	553,757	989,888
10	1074036	HARDWICK CLAUDIA	4	8,381.72	615,942	615,942

The software application we use to process property tax information in Lane County, Ascend, assigns party numbers to each individual listed on an account. When new records are entered or current records are updated, the system checks for an exact match on the name. If an exact match is found, the same party number is assigned. If no exact match is found, a new party number is assigned.





### Top Taxpayers for Tax Year 2012 For Tax District SIUSLAW PUBLIC LIBRARY DISTRICT

Rank	Party Number	TaxPayer Name	# of Parcels	Tax Amount	Assessed Amt	Market Amt
1	1030269	CENTRAL LINCOLN PUD	31	229,274.81	21,057,000	21,057,000
2	1225849	FRED MEYER STORES INC	1	101,226.60	7,653,954	11,511,284
3	1395935	SPRUCE PARTNERS LLC	16	89,079.53	6,735,486	8,965,476
4	1411819	CHARTER COMMUNICATIONS	2	69,275.91	5,389,000	8,485,550
5	1408114	COLUMBIA STATE BANK	110	62,684.68	5,000,056	5,670,027
6	1416797	ON PAR PROPERTIES LLC	78	61,781.99	4,946,086	7,918,008
7	1155476	SAFEWAY INC STORE #363	1	56,939.45	4,305,310	8,005,667
8	1134039	OREGON PACIFIC BANKING CO	4	54,053.34	4,087,085	5,286,494
9	1404193	CUDDEBACK CO	2	46,442.70	3,521,280	3,717,122
10	1423392	CENTURYLINK	7	39,281.31	3,257,000	3,257,000

The software application we use to process property tax information in Lane County, Ascend, assigns party numbers to each individual listed on an account. When new records are entered or current records are updated, the system checks for an exact match on the name. If an exact match is found, the same party number is assigned. If no exact match is found, a new party number is assigned.



### Top Taxpayers for Tax Year 2012 For Tax District SPRINGFIELD ECONOMIC DEVELOPMENT AGENCY

Rank	Party Number	TaxPayer Name	# of Parcels	Tax Amount	Assessed Amt	Market Amt
1	1400229	IP EAT THREE LLC	20	3,769,822.71	225,895,755	227,279,211
2	1175003	SYMANTEC CORPORATION	3	1,497,535.30	86,747,813	88,111,987
3	1063845	GATEWAY MALL PARTNERS	5	1,083,423.79	63,219,398	87,047,019
4	1138124	PEACEHEALTH	25	630,283.64	370,042,294	689,939,471
5	1365794	UNITED STATES BAKERY	11	613,458.58	38,348,208	38,993,018
6	1411830	COMCAST CORPORATION	2	609,544.95	35,556,700	52,760,690
7	1368105	ROSBORO LLC	3	456,528.18	27,360,281	27,360,281
8	1437642	SHEPARD INVESTMENT GROUP LLC	141	455,863.83	27,035,788	35,411,473
9	1391914	RC SPRINGFIELD 2007 LLC	1	455,511.38	24,134,204	43,122,506
10	1346547	SYMANTEC CORPORATION	1	453,924.52	24,378,119	31,255,692

The software application we use to process property tax information in Lane County, Ascend, assigns party numbers to each individual listed on an account. When new records are entered or current records are updated, the system checks for an exact match on the name. If an exact match is found, the same party number is assigned. If no exact match is found, a new party number is assigned.





### Top Taxpayers for Tax Year 2012 For Tax District URBAN RENEWAL AGENCY OF FLORENCE

Rank	Party Number	TaxPayer Name	# of Parcels	Tax Amount	Assessed Amt	Market Amt
1	1225849	FRED MEYER STORES INC	1	101,226.60	7,653,954	11,511,284
2	1395935	SPRUCE PARTNERS LLC	16	89,079.53	6,735,486	8,965,476
3	1030269	CENTRAL LINCOLN PUD	9	88,123.33	6,838,000	6,838,000
4	1408114	COLUMBIA STATE BANK	110	62,684.68	5,000,056	5,670,027
5	1411819	CHARTER COMMUNICATIONS	1	62,106.48	4,696,000	7,394,348
6	1416797	ON PAR PROPERTIES LLC	78	61,781.99	4,946,086	7,918,008
7	1155476	SAFEWAY INC STORE #363	1	56,939.45	4,305,310	8,005,667
8	1134039	OREGON PACIFIC BANKING CO	4	54,053.34	4,087,085	5,286,494
9	1404193	CUDDEBACK CO	2	46,442.70	3,521,280	3,717,122
10	1278075	FRED MEYER STORES INC	1	37,907.16	2,946,213	2,946,213

The software application we use to process property tax information in Lane County, Ascend, assigns party numbers to each individual listed on an account. When new records are entered or current records are updated, the system checks for an exact match on the name. If an exact match is found, the same party number is assigned. If no exact match is found, a new party number is assigned.



### Top Taxpayers for Tax Year 2012 For Tax District VENETA URBAN RENEWAL AGENCY

Rank	Party Number	TaxPayer Name	# of Parcels	Tax Amount	Assessed Amt	Market Amt
1	1358980	DUBLIN INVESTMENTS LLC	2	134,975.09	7,597,040	7,767,869
2	1382259	ATR LAND LLC	34	94,112.27	5,210,212	8,548,699
3	1334741	SHALIMAR MOBILE HOME PARK LLC	2	39,968.52	2,182,951	3,547,121
4	1433067	HOLTE ARDIS	2	33,553.28	1,839,519	2,275,039
5	1328239	TIMBERLINE PROPERTY INVESTMENTS LLC	6	33,343.82	1,821,131	2,178,848
6	1301093	HAMMER-VENETA LLC	1	31,551.87	1,723,261	3,362,757
7	1403286	HAYDEN HOMES LLC	14	26,226.62	1,438,325	2,506,075
8	1353855	HOLTE ARDIS L	2	25,347.76	1,398,353	1,478,834
9	1423392	CENTURYLINK	4	24,493.11	1,395,900	1,395,900
10	1053068	EMERALD PUD	5	24,118.94	1,377,000	1,377,000

The software application we use to process property tax information in Lane County, Ascend, assigns party numbers to each individual listed on an account. When new records are entered or current records are updated, the system checks for an exact match on the name. If an exact match is found, the same party number is assigned. If no exact match is found, a new party number is assigned.



### Top Taxpayers for Tax Year 2012 For Tax District WESTERN LANE AMBULANCE DISTRICT

Rank	Party Number	TaxPayer Name	# of Parcels	Tax Amount	Assessed Amt	Market Amt
1	1030269	CENTRAL LINCOLN PUD	49	263,641.60	24,905,000	24,905,000
2	1225849	FRED MEYER STORES INC	1	101,226.60	7,653,954	11,511,284
3	1411819	CHARTER COMMUNICATIONS	6	89,776.15	7,422,000	11,686,724
4	1395935	SPRUCE PARTNERS LLC	16	89,079.53	6,735,486	8,965,476
5	1408114	COLUMBIA STATE BANK	110	62,684.68	5,000,056	5,670,027
6	1416797	ON PAR PROPERTIES LLC	78	61,781.99	4,946,086	7,918,008
7	1155476	SAFEWAY INC STORE #363	1	56,939.45	4,305,310	8,005,667
8	1387841	ROSBORO LLC	109	55,184.79	6,659,775	11,274,917
9	1134039	OREGON PACIFIC BANKING CO	4	54,053.34	4,087,085	5,286,494
10	1042502	DAVIDSON INDUSTRIES INC	101	53,116.58	5,391,524	12,165,791

The software application we use to process property tax information in Lane County, Ascend, assigns party numbers to each individual listed on an account. When new records are entered or current records are updated, the system checks for an exact match on the name. If an exact match is found, the same party number is assigned. If no exact match is found, a new party number is assigned.



LACONE CO SECON

### Top Taxpayers for Tax Year 2012 For Tax District WESTRIDGE WATER SUPPLY DISTRICT

Rank	Party Number	TaxPayer Name	# of Parcels	Tax Amount	Assessed Amt	Market Amt
1	1039688	CRIST DONALD J & DONNA J	2	1,606.23	149,349	163,214
2	1290762	VANCE LEONARD L & SUSAN A	1	1,524.54	142,130	142,130
3	1310515	DEAN DENISE R	1	1,379.96	128,652	128,652
4	1357731	TAYLOR-MINER ANDREA G & KELLY D	1	1,371.59	127,871	127,871
5	1301676	BAILEY JULIE	1	1,356.90	125,754	127,362
6	1377865	STEVENS KENNETH M & JANICE M	1	1,337.23	124,670	124,670
7	1316600	O'HARA DAVID	1	1,334.45	124,410	124,410
8	1271411	FROHMUTH LAWRENCE TE/FROHMUTH N RUTH TE	1	1,274.91	118,857	118,857
9	1333459	KROMWALL DENNIS K	1	1,251.17	116,645	116,645
10	1260886	CARTER ALAN A & SAMANTHA	1	1,240.99	115,696	115,696

The software application we use to process property tax information in Lane County, Ascend, assigns party numbers to each individual listed on an account. When new records are entered or current records are updated, the system checks for an exact match on the name. If an exact match is found, the same party number is assigned. If no exact match is found, a new party number is assigned.



### Top Taxpayers for Tax Year 2012 For Tax District WILLAMALANE PARK & RECREATION DISTRICT

Rank	Party Number	TaxPayer Name	# of Parcels	Tax Amount	Assessed Amt	Market Amt
1	1400229	IP EAT THREE LLC	20	3,769,822.71	225,895,755	227,279,211
2	1175003	SYMANTEC CORPORATION	3	1,497,535.30	86,747,813	88,111,987
3	1063845	GATEWAY MALL PARTNERS	5	1,083,423.79	63,219,398	87,047,019
4	1138124	PEACEHEALTH	25	630,283.64	370,042,294	689,939,471
5	1365794	UNITED STATES BAKERY	11	613,458.58	38,348,208	38,993,018
6	1411830	COMCAST CORPORATION	2	609,544.95	35,556,700	52,760,690
7	1368105	ROSBORO LLC	3	456,528.18	27,360,281	27,360,281
8	1437642	SHEPARD INVESTMENT GROUP LLC	141	455,863.83	27,035,788	35,411,473
9	1391914	RC SPRINGFIELD 2007 LLC	1	455,511.38	24,134,204	43,122,506
10	1346547	SYMANTEC CORPORATION	1	453,924.52	24,378,119	31,255,692

The software application we use to process property tax information in Lane County, Ascend, assigns party numbers to each individual listed on an account. When new records are entered or current records are updated, the system checks for an exact match on the name. If an exact match is found, the same party number is assigned. If no exact match is found, a new party number is assigned.