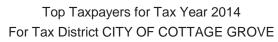


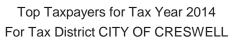
Rank	Party Number	TaxPayer Name	# of Parcels	Tax Amount	Assessed Amt	Market Amt
1	1263924	4710 LLC	6	246,182.77	17,069,055	17,069,055
2	1430928	LOJO PROPERTIES LLC	3	120,219.29	8,330,223	8,330,223
3	1158345	SCHOELLHORN ENTERPRISES INC	4	91,275.92	6,324,682	6,324,682
4	1317494	GEORGIA 01 LLC	2	67,803.01	4,578,715	5,300,986
5	1284376	COBURG 5 LLC	7	61,487.32	3,926,018	8,038,600
6	1181338	TRIAD MACHINERY INC	3	58,619.59	3,929,062	5,764,120
7	1465699	PACIFIC DETROIT REALTY LLC	3	50,686.48	3,279,489	4,511,032
8	1079066	HERTZ EQUIPMENT RENTAL CORP	1	44,746.81	3,100,592	3,100,592
9	1259581	PAUL D WILLIAMS LLC	4	40,929.95	2,613,412	6,057,427
10	1441729	MT VERNON SEAFOODS LLC	8	35,194.46	2,247,196	5,951,164

The software application we use to process property tax information in Lane County, Ascend, assigns party numbers to each individual listed on an account. When new records are entered or current records are updated, the system checks for an exact match on the name. If an exact match is found, the same party number is assigned. If no exact match is found, a new party number is assigned.



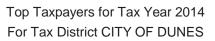
Rank	Party Number	TaxPayer Name	# of Parcels	Tax Amount	Assessed Amt	Market Amt
1	1236746	WAL-MART REAL ESTATE BUSINESS TRUST	1	168,284.02	9,340,550	15,293,912
2	1271845	VILLAGE GREEN RESORT LLC	3	100,632.92	5,841,658	6,670,067
3	1155475	SAFEWAY INC STORE #1458	3	85,103.47	5,008,961	5,325,252
4	1410565	GREGORY A FALK LLC	1	76,371.15	4,238,956	6,926,286
5	1110613	MAGNOLIA GARDENS ASSISTED	1	69,637.14	3,865,187	4,439,733
6	1411819	CHARTER COMMUNICATIONS	1	65,707.98	3,647,100	4,301,124
7	1192561	WHITTAKER-NORTHWEST PARTNERS	4	62,574.20	3,473,161	4,489,731
8	1459502	HONE INVESTMENTS LLC	1	58,279.27	3,234,772	5,078,531
9	1186814	WAL-MART STORES INC	1	54,875.20	3,250,996	3,250,996
10	1093093	K & M HOLDINGS LLC	1	53,914.16	3,194,061	3,194,061

The software application we use to process property tax information in Lane County, Ascend, assigns party numbers to each individual listed on an account. When new records are entered or current records are updated, the system checks for an exact match on the name. If an exact match is found, the same party number is assigned. If no exact match is found, a new party number is assigned.



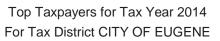
Rank	Party Number	TaxPayer Name	# of Parcels	Tax Amount	Assessed Amt	Market Amt
1	1334690	PLISKA INVESTMENTS LLC	28	86,133.13	5,449,736	7,666,290
2	1423392	CENTURYLINK	4	46,985.85	3,035,400	3,035,400
3	1411819	CHARTER COMMUNICATIONS	1	42,680.29	2,673,500	3,152,932
4	1224388	MALK LLC	4	41,648.28	2,608,855	5,301,905
5	1316983	SAFARI ENTERPRISES INC	2	40,387.09	2,529,368	4,801,689
6	1464407	NHI-REIT OF OREGON LLC	1	36,322.43	2,275,243	2,905,230
7	1230093	HAMMER BROTHERS LLC	3	34,420.24	2,156,089	2,525,330
8	1338850	KOGAP ENTERPRISES INC	1	33,094.38	2,105,307	2,204,897
9	1112269	MARQUESS PROPERTIES LTD	6	32,894.10	2,060,492	4,115,801
10	1039545	CRESWELL COURT LLC	1	28,126.37	1,761,355	4,941,640

The software application we use to process property tax information in Lane County, Ascend, assigns party numbers to each individual listed on an account. When new records are entered or current records are updated, the system checks for an exact match on the name. If an exact match is found, the same party number is assigned. If no exact match is found, a new party number is assigned.



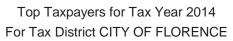
Rank	Party Number	TaxPayer Name	# of Parcels	Tax Amount	Assessed Amt	Market Amt
1	1030269	CENTRAL LINCOLN PUD	1	14,466.59	1,360,000	1,360,000
2	1448137	BANG CHARLES HUNTER JR	3	13,225.78	1,251,717	1,251,717
3	1087433	JACKSON DAVID W & KAREN S	7	11,762.55	1,039,745	1,229,609
4	1467487	CUMMINGS TRUST	2	10,899.72	1,028,674	1,042,036
5	1341457	MIRVIS JOSEPH G	16	10,207.11	932,697	1,286,173
6	1111959	MARINESI SANTO S TE	5	10,082.75	943,282	1,869,159
7	1304738	POTTER GERALD GORDON	1	10,073.26	956,034	972,431
8	1337629	SAUTER & ASSOCIATES INC	10	9,258.30	948,438	960,926
9	1010088	BALANCO JOHN J & TONI M	1	8,933.41	825,000	893,700
10	1422775	D B DIMON PROPERTIES LLC	6	8,750.76	760,183	1,222,335

The software application we use to process property tax information in Lane County, Ascend, assigns party numbers to each individual listed on an account. When new records are entered or current records are updated, the system checks for an exact match on the name. If an exact match is found, the same party number is assigned. If no exact match is found, a new party number is assigned.



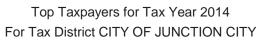
Rank	Party Number	TaxPayer Name	# of Parcels	Tax Amount	Assessed Amt	Market Amt
1	1411830	COMCAST CORPORATION	1	2,396,987.22	128,755,900	170,882,856
2	1359672	VALLEY RIVER CENTER	13	1,977,308.75	113,970,174	134,717,434
3	1437642	SHEPARD INVESTMENT GROUP LLC	83	1,175,664.19	64,685,823	91,237,520
4	1400194	VERIZON COMMUNICATIONS	5	1,113,849.91	65,799,000	65,799,000
5	1230342	MCKAY INVESTMENT COMPANY LLC	8	1,042,453.03	56,942,365	86,841,312
6	1312855	CHASE VILLAGE LLC	3	712,422.26	37,585,917	53,643,011
7	1423392	CENTURYLINK	6	699,376.24	41,192,500	41,192,500
8	1122943	MOLECULAR PROBES INC	9	616,933.70	36,294,736	36,523,115
9	1270654	HYNIX SEMICONDUCTOR MFG AMERICA INC	8	594,169.22	34,903,780	36,746,959
10	1130492	NORTHWEST NATURAL GAS CO	7	590,860.80	34,825,400	34,825,400

The software application we use to process property tax information in Lane County, Ascend, assigns party numbers to each individual listed on an account. When new records are entered or current records are updated, the system checks for an exact match on the name. If an exact match is found, the same party number is assigned. If no exact match is found, a new party number is assigned.



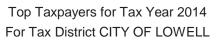
Rank	Party Number	TaxPayer Name	# of Parcels	Tax Amount	Assessed Amt	Market Amt
1	1225849	FRED MEYER STORES INC	1	115,972.61	8,120,080	11,165,945
2	1411819	CHARTER COMMUNICATIONS	1	110,899.85	7,764,900	9,157,359
3	1395935	SPRUCE PARTNERS LLC	16	102,056.00	7,145,677	8,696,503
4	1030269	CENTRAL LINCOLN PUD	9	96,277.74	6,896,000	6,896,000
5	1416797	ON PAR PROPERTIES LLC	78	65,810.58	4,898,439	7,628,761
6	1408114	COLUMBIA STATE BANK	110	65,692.48	4,928,117	5,331,590
7	1155476	SAFEWAY INC STORE #363	1	65,233.99	4,567,503	7,765,493
8	1134039	OREGON PACIFIC BANKING CO	4	61,927.44	4,335,988	5,127,895
9	1399084	HANSON ROBERT J	8	44,285.45	3,101,970	4,399,541
10	1468045	RW RAD FLORENCE LLC	1	42,295.52	3,025,641	3,047,805

The software application we use to process property tax information in Lane County, Ascend, assigns party numbers to each individual listed on an account. When new records are entered or current records are updated, the system checks for an exact match on the name. If an exact match is found, the same party number is assigned. If no exact match is found, a new party number is assigned.



Rank	Party Number	TaxPayer Name	# of Parcels	Tax Amount	Assessed Amt	Market Amt
1	1427463	LEE RONALD E	5	112,223.34	7,412,710	8,186,388
2	1224271	MID-VALLEY PROPERTIES OF OREGON LLC	1	97,300.37	6,246,012	9,715,535
3	1402526	LEE ROBERT B	5	63,779.07	4,191,776	4,225,297
4	1455486	FC RANGER RE JUNCTION CITY (OR) LLC	1	61,583.68	4,022,282	4,131,149
5	1155477	SAFEWAY INC STORE #386	2	60,413.08	3,878,102	5,249,705
6	1002557	ACTA LIMITED PARTNERSHIP	5	47,397.54	3,026,976	5,177,994
7	1390598	ALDER EMILY C	3	40,349.69	2,601,655	3,551,867
8	1044705	DEL CORPORATION	3	35,351.79	2,323,466	2,742,008
9	1130492	NORTHWEST NATURAL GAS CO	3	33,835.05	2,215,900	2,215,900
10	1417191	MEADOW ON PITNEY POND LLC	6	33,440.86	2,147,873	3,512,438

The software application we use to process property tax information in Lane County, Ascend, assigns party numbers to each individual listed on an account. When new records are entered or current records are updated, the system checks for an exact match on the name. If an exact match is found, the same party number is assigned. If no exact match is found, a new party number is assigned.



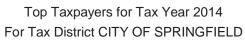
Rank	Party Number	TaxPayer Name	# of Parcels	Tax Amount	Assessed Amt	Market Amt
1	1182000	TU-MAC INC	1	29,205.58	2,426,660	2,426,660
2	1108464	LOWELL INDUSTRIAL DEVELOPMENT	3	16,401.37	1,362,770	1,362,770
3	1317880	GEORGE WILLIAM D & RUTH M	6	9,760.88	755,573	1,045,542
4	1404693	C & S DEVELOPMENTS INC	21	6,584.33	543,547	620,555
5	1454769	NELSON ALEXANDER & PATRICIA ANN	5	6,562.58	523,837	598,801
6	1423392	CENTURYLINK	2	5,709.55	474,400	474,400
7	1364443	TSCHIRGI SCOT W & MAROLYN A	3	5,072.32	392,675	547,298
8	1350307	VALENCIA JERRY L & JULIE E	1	5,041.64	390,265	467,838
9	1469611	VANMASTRIGT WILLIAM	1	4,991.05	386,349	465,131
10	1308428	ESCHENBACHER JAMES & KARLA	1	4,867.26	376,767	524,798

The software application we use to process property tax information in Lane County, Ascend, assigns party numbers to each individual listed on an account. When new records are entered or current records are updated, the system checks for an exact match on the name. If an exact match is found, the same party number is assigned. If no exact match is found, a new party number is assigned.

#### Top Taxpayers for Tax Year 2014 For Tax District CITY OF OAKRIDGE

Rank	Party Number	TaxPayer Name	# of Parcels	Tax Amount	Assessed Amt	Market Amt
1	1259170	CASEY & CASEY LLC	60	36,988.89	2,245,450	2,246,574
2	1147129	RAY'S FOOD PLACE	6	27,997.78	1,702,474	2,253,058
3	1387378	LETAP LLC	3	22,764.53	1,370,781	1,787,875
4	1183127	UNION PACIFIC RAILROAD CO	6	18,291.13	1,100,000	1,881,420
5	1245880	LANE COUNTY	30	16,710.38	1,012,700	1,012,723
6	1423392	CENTURYLINK	3	13,961.85	874,600	874,600
7	1135140	OWEN WILLIAM W JR	8	12,270.52	756,625	795,658
8	1189643	WEDDLE JOHN H & VERA G	6	11,863.16	716,662	1,048,067
9	1323165	STAUB BROTHERS LLC	2	11,306.76	679,971	1,342,935
10	1388029	RICHARDSON ROBERT L & JUDITH J	3	10,687.25	642,714	898,010

The software application we use to process property tax information in Lane County, Ascend, assigns party numbers to each individual listed on an account. When new records are entered or current records are updated, the system checks for an exact match on the name. If an exact match is found, the same party number is assigned. If no exact match is found, a new party number is assigned.



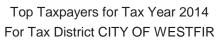
Rank	Party Number	TaxPayer Name	# of Parcels	Tax Amount	Assessed Amt	Market Amt
1	1400229	IP EAT THREE LLC	20	5,331,253.39	228,408,199	229,794,127
2	1175003	SYMANTEC CORPORATION	3	1,579,787.43	87,644,726	87,644,726
3	1063845	GATEWAY MALL PARTNERS	5	1,027,391.95	58,141,526	80,659,238
4	1411830	COMCAST CORPORATION	2	768,316.37	42,310,500	56,153,846
5	1138124	PEACEHEALTH	25	712,927.16	392,493,343	690,379,674
6	1365794	UNITED STATES BAKERY	11	634,002.53	35,012,817	35,589,924
7	1391914	RC SPRINGFIELD 2007 LLC	1	520,820.74	25,603,977	43,122,506
8	1437642	SHEPARD INVESTMENT GROUP LLC	145	520,163.61	28,909,543	38,259,328
9	1368105	ROSBORO LLC	3	507,599.35	29,090,455	29,090,455
10	1346547	SYMANTEC CORPORATION	1	499,632.33	25,862,747	28,245,794

The software application we use to process property tax information in Lane County, Ascend, assigns party numbers to each individual listed on an account. When new records are entered or current records are updated, the system checks for an exact match on the name. If an exact match is found, the same party number is assigned. If no exact match is found, a new party number is assigned.

#### Top Taxpayers for Tax Year 2014 For Tax District CITY OF VENETA

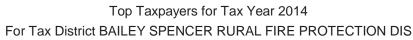
Rank	Party Number	TaxPayer Name	# of Parcels	Tax Amount	Assessed Amt	Market Amt
1	1448969	LU LU LLC	2	133,828.03	7,580,991	7,930,900
2	1382259	ATR LAND LLC	33	88,952.63	4,930,711	8,868,635
3	1334741	SHALIMAR MOBILE HOME PARK LLC	2	42,793.75	2,315,892	3,618,062
4	1433067	HOLTE ARDIS	2	35,743.59	1,946,361	2,214,669
5	1328239	TIMBERLINE PROPERTY INVESTMENTS LLC	6	35,666.16	1,932,040	2,286,577
6	1301093	HAMMER-VENETA LLC	1	33,782.18	1,828,208	3,463,638
7	1353855	HOLTE ARDIS L	2	25,311.92	1,472,102	1,472,102
8	1423392	CENTURYLINK	4	25,200.32	1,465,800	1,465,800
9	1053068	EMERALD PUD	4	24,730.12	1,439,000	1,439,000
10	1403286	HAYDEN HOMES LLC	11	24,202.79	1,320,218	2,537,157

The software application we use to process property tax information in Lane County, Ascend, assigns party numbers to each individual listed on an account. When new records are entered or current records are updated, the system checks for an exact match on the name. If an exact match is found, the same party number is assigned. If no exact match is found, a new party number is assigned.



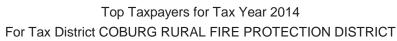
Rank	Party Number	TaxPayer Name	# of Parcels	Tax Amount	Assessed Amt	Market Amt
1	1457198	ZAYO GROUP LLC	1	15,512.99	940,700	940,700
2	1430418	SCHEFFLER CARL J & AMORY ALICE A	2	4,297.93	230,361	369,570
3	1035489	COLLINS KAYE M	1	3,721.18	213,206	222,471
4	1157265	SCHABTACH ERIC	4	3,280.51	172,678	312,178
5	1078018	HENDERSON DONALD E & B W	1	3,276.83	178,969	196,250
6	1452990	MENDONCA MANUEL V & MARILYN S	1	3,261.37	193,749	193,749
7	1437764	BENNER JAMES R	2	3,000.95	174,479	193,984
8	1468418	ROBERT & KATHERINE BISHOP TRUST	1	2,928.95	164,028	178,959
9	1035657	COLP DONALD J & BARBARA L	2	2,882.09	157,591	186,698
10	1436863	NORRIS MAX E	2	2,622.18	149,089	186,310

The software application we use to process property tax information in Lane County, Ascend, assigns party numbers to each individual listed on an account. When new records are entered or current records are updated, the system checks for an exact match on the name. If an exact match is found, the same party number is assigned. If no exact match is found, a new party number is assigned.



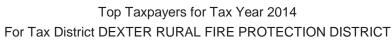
Rank	Party Number	TaxPayer Name	# of Parcels	Tax Amount	Assessed Amt	Market Amt
1	1394771	LANZ BRENT S	2	15,522.29	1,172,157	2,218,339
2	1464039	BODEN DISCLAIMER TRUST	5	12,009.23	951,029	1,375,906
3	1423740	WOLFE MICHAEL L & DENISE L	1	8,287.65	742,361	937,752
4	1443745	CHAPPELL JAY H	1	8,152.29	722,997	757,892
5	1080595	HIRONS PHYLLIS J	1	8,114.90	612,792	891,422
6	1074882	HARRIS ROBERT W	1	7,713.16	596,563	808,653
7	1219733	MONTGOMERY DENISE CUDDEBACK	1	7,559.25	645,351	717,848
8	1378539	YOUNG MICHAEL T & KATHERINE L	1	7,186.36	542,674	805,113
9	1409501	ZIENTARA KENNETH A	2	6,976.80	523,934	900,071
10	1295644	VELARDE JOAN K	1	6,822.54	604,631	620,605

The software application we use to process property tax information in Lane County, Ascend, assigns party numbers to each individual listed on an account. When new records are entered or current records are updated, the system checks for an exact match on the name. If an exact match is found, the same party number is assigned. If no exact match is found, a new party number is assigned.



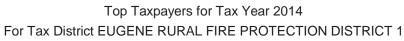
Rank	Party Number	TaxPayer Name	# of Parcels	Tax Amount	Assessed Amt	Market Amt
1	1263924	4710 LLC	6	246,182.77	17,069,055	17,069,055
2	1430928	LOJO PROPERTIES LLC	3	120,219.29	8,330,223	8,330,223
3	1158345	SCHOELLHORN ENTERPRISES INC	4	91,275.92	6,324,682	6,324,682
4	1053068	EMERALD PUD	5	82,362.90	8,013,000	8,013,000
5	1317494	GEORGIA 01 LLC	2	67,803.01	4,578,715	5,300,986
6	1284376	COBURG 5 LLC	7	61,487.32	3,926,018	8,038,600
7	1181338	TRIAD MACHINERY INC	3	58,619.59	3,929,062	5,764,120
8	1377062	CPM DEVELOPMENT CORPORATION	3	55,765.99	5,413,144	5,453,904
9	1465699	PACIFIC DETROIT REALTY LLC	3	50,686.48	3,279,489	4,511,032
10	1079066	HERTZ EQUIPMENT RENTAL CORP	1	44,746.81	3,100,592	3,100,592

The software application we use to process property tax information in Lane County, Ascend, assigns party numbers to each individual listed on an account. When new records are entered or current records are updated, the system checks for an exact match on the name. If an exact match is found, the same party number is assigned. If no exact match is found, a new party number is assigned.



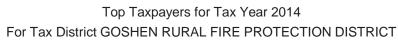
Rank	Party Number	TaxPayer Name	# of Parcels	Tax Amount	Assessed Amt	Market Amt
1	1053068	EMERALD PUD	3	28,407.20	2,647,000	2,647,000
2	1133147	ON THE WAY INC	3	10,441.44	929,352	1,210,894
3	1189065	BJ REAL PROPERTIES LLC	3	10,416.56	926,048	1,216,689
4	1321024	J & J REAL PROPERTIES LLC	9	10,254.99	430,133	1,037,432
5	1304708	ROY & JEANNE GOOD JOINT REVOCABLE LIV TR	1	8,461.87	325,328	353,369
6	1468082	TIMOTHY CLINE LIVING TRUST	2	8,266.27	760,552	905,356
7	1437642	SHEPARD INVESTMENT GROUP LLC	1	8,231.79	731,819	1,019,805
8	1078799	HERMAN DANIEL C & SARA J	1	6,384.22	288,510	335,700
9	1318196	GREEN JAMES A & BETH L	1	6,361.85	590,992	590,992
10	1393844	EVERETT CLIFFORD ADAMS	4	5,881.10	526,123	797,569

The software application we use to process property tax information in Lane County, Ascend, assigns party numbers to each individual listed on an account. When new records are entered or current records are updated, the system checks for an exact match on the name. If an exact match is found, the same party number is assigned. If no exact match is found, a new party number is assigned.



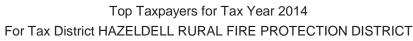
Rank	Party Number	TaxPayer Name	# of Parcels	Tax Amount	Assessed Amt	Market Amt
1	1295932	FISHER BROADCASTING-OREGON TV LLC	4	41,585.65	3,652,029	3,652,029
2	1298661	FISHER BROADCASTING ORE TV LLC	1	34,988.42	2,064,141	2,064,141
3	1432248	JDN PROPERTIES II LLC	2	21,361.42	1,601,151	2,254,704
4	1400856	ZAUNER RONALD & MARGO GREENE	3	15,558.06	1,258,426	1,539,537
5	1099026	KOSEK PETER	1	13,371.83	1,183,306	1,183,306
6	1326728	HAUGLAND ALEXANDER D	2	12,511.55	1,061,213	1,151,846
7	1319553	KIEFER JOHN P II & CORINNE R	1	12,275.50	971,476	1,230,961
8	1308399	LAING BRENT & MICHELLE	1	11,848.46	912,984	1,219,259
9	1421837	HAUCK ERIK F & NICOLE M	2	11,494.98	952,879	1,107,030
10	1184683	VANVOORHIS RODGER A & P C	1	11,340.32	981,175	1,031,703

The software application we use to process property tax information in Lane County, Ascend, assigns party numbers to each individual listed on an account. When new records are entered or current records are updated, the system checks for an exact match on the name. If an exact match is found, the same party number is assigned. If no exact match is found, a new party number is assigned.



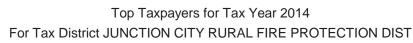
Rank	Party Number	TaxPayer Name	# of Parcels	Tax Amount	Assessed Amt	Market Amt
1	1208942	JOHNSON CRUSHERS INTERNATIONAL INC	7	127,415.32	12,236,900	12,532,645
2	1053068	EMERALD PUD	7	89,753.66	8,585,000	8,585,000
3	1193654	WILLAMETTE BEVERAGE CO	6	54,662.98	5,021,079	6,342,718
4	1130507	NORTHWEST PIPELINE CORP	3	41,825.43	3,104,000	3,104,000
5	1434807	HENTON COLBY	8	40,467.07	3,888,091	3,953,317
6	1130492	NORTHWEST NATURAL GAS CO	5	32,072.15	3,051,000	3,051,000
7	1406969	WEYERHAEUSER NR COMPANY	5	21,096.61	1,937,833	3,806,843
8	1459999	WILLAMETTE LEADERSHIP ACADEMY	2	20,392.40	1,873,148	2,844,140
9	1400194	VERIZON COMMUNICATIONS	4	18,328.96	1,570,000	1,570,000
10	1324243	SOUTH EUGENE STORAGE LLC	2	18,321.78	1,682,951	2,353,314

The software application we use to process property tax information in Lane County, Ascend, assigns party numbers to each individual listed on an account. When new records are entered or current records are updated, the system checks for an exact match on the name. If an exact match is found, the same party number is assigned. If no exact match is found, a new party number is assigned.



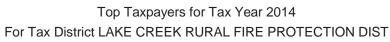
Rank	Party Number	TaxPayer Name	# of Parcels	Tax Amount	Assessed Amt	Market Amt
1	1392606	WESTFIR INVESTMENTS LLC	2	10,847.12	1,005,797	1,666,290
2	1103688	LEAVITT KEITH R TE	1	6,192.91	565,089	917,160
3	1437772	KLOSSNER CYNTHIA M	1	5,048.95	282,525	289,885
4	1032804	CIRCLE BAR PROPRIETARY	1	4,869.29	451,504	676,971
5	1124438	MORITZ EUGENE D & VIANN O	6	4,490.21	410,676	815,843
6	1301836	BRIEGLEB KENNETH B & DIANE M	2	3,806.69	374,311	381,123
7	1125157	MOSES BRUCE R & JAN E	1	3,774.53	372,478	399,294
8	1012172	BATCHELOR DAVID M & JANET L	1	3,707.81	359,837	359,837
9	1135140	OWEN WILLIAM W JR	2	3,621.59	352,131	363,735
10	1328591	FRELICH PETER R	1	3,549.94	338,101	363,775

The software application we use to process property tax information in Lane County, Ascend, assigns party numbers to each individual listed on an account. When new records are entered or current records are updated, the system checks for an exact match on the name. If an exact match is found, the same party number is assigned. If no exact match is found, a new party number is assigned.



Rank	Party Number	TaxPayer Name	# of Parcels	Tax Amount	Assessed Amt	Market Amt
1	1468574	JC-BIOMETHANE LLC	3	147,239.89	15,573,682	16,746,607
2	1053068	EMERALD PUD	8	125,372.35	12,835,000	12,835,000
3	1427463	LEE RONALD E	5	112,223.34	7,412,710	8,186,388
4	1224271	MID-VALLEY PROPERTIES OF OREGON LLC	1	97,300.37	6,246,012	9,715,535
5	1402526	LEE ROBERT B	5	63,779.07	4,191,776	4,225,297
6	1455486	FC RANGER RE JUNCTION CITY (OR) LLC	1	61,583.68	4,022,282	4,131,149
7	1155477	SAFEWAY INC STORE #386	2	60,413.08	3,878,102	5,249,705
8	1160831	SHADOW HILLS COUNTRY CLUB	2	59,449.38	5,225,687	6,586,002
9	1411830	COMCAST CORPORATION	2	57,456.46	4,921,000	6,531,076
10	1130492	NORTHWEST NATURAL GAS CO	7	55,908.18	4,568,800	4,568,800

The software application we use to process property tax information in Lane County, Ascend, assigns party numbers to each individual listed on an account. When new records are entered or current records are updated, the system checks for an exact match on the name. If an exact match is found, the same party number is assigned. If no exact match is found, a new party number is assigned.



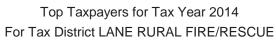
Rank	Party Number	TaxPayer Name	# of Parcels	Tax Amount	Assessed Amt	Market Amt
1	1465864	CIRCLE OF CHILDREN	2	24,005.90	2,116,046	2,645,900
2	1141439	PIONEER TELEPHONE COOP	3	6,277.50	603,600	603,600
3	1090371	JOHNSON DAVID ALAN & JANET M	1	3,492.58	335,821	335,821
4	1351423	GEE DANIEL T	1	3,231.72	284,866	386,933
5	1438651	CARLSON DAVID Q	1	3,225.53	284,320	347,379
6	1441006	CROY JEFFREY F	3	3,208.59	294,007	338,301
7	1249270	MCVAY HAZEL A TE	5	3,068.76	268,819	422,808
8	1295769	OTT CODY	2	3,035.57	265,214	375,877
9	1326005	HUNTER PHILLIP M & CHERYL A	1	2,987.22	280,860	280,860
10	1170537	STEINHAUER SAMUEL R & J L	1	2,934.84	282,193	289,175

The software application we use to process property tax information in Lane County, Ascend, assigns party numbers to each individual listed on an account. When new records are entered or current records are updated, the system checks for an exact match on the name. If an exact match is found, the same party number is assigned. If no exact match is found, a new party number is assigned.

#### Top Taxpayers for Tax Year 2014 For Tax District LANE COUNTY FIRE DISTRICT #1

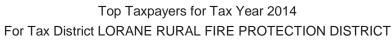
Rank	Party Number	TaxPayer Name	# of Parcels	Tax Amount	Assessed Amt	Market Amt
1	1448969	LU LU LLC	1	133,318.38	7,550,091	7,900,000
2	1053068	EMERALD PUD	8	106,448.33	8,561,000	8,561,000
3	1382259	ATR LAND LLC	34	90,121.24	5,024,028	9,075,379
4	1435198	SENECA NOTI LLC	13	89,889.78	7,545,523	7,885,428
5	1359343	VAUGHN LAND LLC	2	53,407.31	5,283,603	5,283,603
6	1334741	SHALIMAR MOBILE HOME PARK LLC	2	42,793.75	2,315,892	3,618,062
7	1057190	FERN RIDGE SHORES LLC	2	38,210.07	3,052,424	4,151,596
8	1433067	HOLTE ARDIS	2	35,743.59	1,946,361	2,214,669
9	1328239	TIMBERLINE PROPERTY INVESTMENTS LLC	6	35,666.16	1,932,040	2,286,577
10	1301093	HAMMER-VENETA LLC	1	33,782.18	1,828,208	3,463,638

The software application we use to process property tax information in Lane County, Ascend, assigns party numbers to each individual listed on an account. When new records are entered or current records are updated, the system checks for an exact match on the name. If an exact match is found, the same party number is assigned. If no exact match is found, a new party number is assigned.



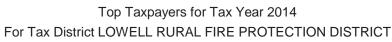
Rank	Party Number	TaxPayer Name	# of Parcels	Tax Amount	Assessed Amt	Market Amt
1	1160801	SFPP LP	20	344,664.10	30,835,738	31,458,947
2	1160295	SENECA SAWMILL CO	12	262,596.65	23,470,456	24,353,990
3	1465552	ATTUNE FOODS LLC	3	205,127.54	18,364,806	18,364,806
4	1382435	GEORGIA PACIFIC CHEMICALS LLC	2	179,412.06	16,062,531	16,062,531
5	1433725	NORTHWEST HARDWOODS INC	8	118,662.48	10,572,959	11,020,401
6	1402532	PETERSON PACIFIC CORP	3	104,972.21	9,319,022	10,306,389
7	1427234	STATES INDUSTRIES LLC	8	102,823.73	9,196,620	9,774,994
8	1116746	MCFARLAND L D CO	3	88,162.80	7,893,103	7,893,103
9	1248625	GMD INVESTMENTS LLC	28	83,725.39	7,305,180	18,617,972
10	1134057	OREGON PRECISION INDUSTRIES	1	80,321.76	6,743,460	6,743,460

The software application we use to process property tax information in Lane County, Ascend, assigns party numbers to each individual listed on an account. When new records are entered or current records are updated, the system checks for an exact match on the name. If an exact match is found, the same party number is assigned. If no exact match is found, a new party number is assigned.



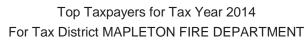
Rank	Party Number	TaxPayer Name	# of Parcels	Tax Amount	Assessed Amt	Market Amt
1	1245202	KING ESTATE WINERY LIMITED PRTSHP 99%	5	15,643.75	1,393,965	2,975,442
2	1467033	LORANE HERITAGE LLC	4	12,957.02	1,066,310	1,583,236
3	1053068	EMERALD PUD	1	11,409.94	1,139,000	1,139,000
4	1459754	KESTER LINDE G	1	7,375.54	736,265	736,265
5	1372998	TANDROW JAMES M	2	5,680.52	499,115	621,991
6	1030335	CERNOZUBOV-DIGMAN KATARINA	2	4,942.92	487,440	764,416
7	1105364	LEWELLEN MICHAEL D	2	4,251.80	372,204	466,591
8	1116314	MCDONALD BRUCE & B J	1	4,047.01	403,993	411,029
9	1118381	MCNUTT JAMES P & MARGARET S	1	3,987.42	382,711	400,183
10	1056523	FAST DONALD P	1	3,835.76	377,346	388,484

The software application we use to process property tax information in Lane County, Ascend, assigns party numbers to each individual listed on an account. When new records are entered or current records are updated, the system checks for an exact match on the name. If an exact match is found, the same party number is assigned. If no exact match is found, a new party number is assigned.



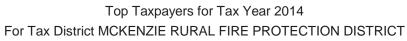
Rank	Party Number	TaxPayer Name	# of Parcels	Tax Amount	Assessed Amt	Market Amt
1	1182000	TU-MAC INC	1	29,205.58	2,426,660	2,426,660
2	1116544	MCDOUGAL NORMAN N	6	19,232.88	1,796,423	2,315,266
3	1429718	FALL CREEK STEWART FARM LLC	1	16,492.14	1,533,126	4,035,411
4	1108464	LOWELL INDUSTRIAL DEVELOPMENT	3	16,401.37	1,362,770	1,362,770
5	1317880	GEORGE WILLIAM D & RUTH M	6	9,760.88	755,573	1,045,542
6	1399994	HAYDEN LYNETTE A	1	9,548.72	959,744	1,028,004
7	1163571	SIMPSON KERNEY J	1	8,260.32	800,633	893,390
8	1053068	EMERALD PUD	1	7,691.85	779,000	779,000
9	1255449	SENN LAURENCE E & CYNTHIA M	1	7,666.37	722,814	898,492
10	1388652	FULGINITI LINDA M	1	7,070.19	657,252	909,870

The software application we use to process property tax information in Lane County, Ascend, assigns party numbers to each individual listed on an account. When new records are entered or current records are updated, the system checks for an exact match on the name. If an exact match is found, the same party number is assigned. If no exact match is found, a new party number is assigned.



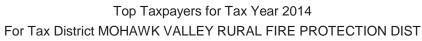
Rank	Party Number	TaxPayer Name	# of Parcels	Tax Amount	Assessed Amt	Market Amt
1	1042502	DAVIDSON INDUSTRIES INC	21	24,180.80	2,191,794	2,664,541
2	1030269	CENTRAL LINCOLN PUD	5	22,759.17	2,169,000	2,169,000
3	1411819	CHARTER COMMUNICATIONS	2	9,989.50	915,200	1,079,320
4	1423392	CENTURYLINK	5	8,735.94	823,100	823,100
5	1299329	MCCOY DONALD L	2	5,418.74	481,508	525,840
6	1400194	VERIZON COMMUNICATIONS	1	4,449.14	437,000	437,000
7	1254408	FOSS DELORES J TE	2	4,002.43	360,803	392,489
8	1078186	HENDRICKSEN JAY & CHARLOTTA	2	3,984.62	336,977	537,384
9	1360066	SCHMIDT MARK	1	3,959.31	356,488	372,400
10	1458667	HILE ROBERT DAVID	1	3,875.86	362,317	362,317

The software application we use to process property tax information in Lane County, Ascend, assigns party numbers to each individual listed on an account. When new records are entered or current records are updated, the system checks for an exact match on the name. If an exact match is found, the same party number is assigned. If no exact match is found, a new party number is assigned.



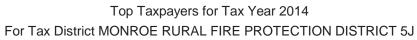
Rank	Party Number	TaxPayer Name	# of Parcels	Tax Amount	Assessed Amt	Market Amt
1	1117563	MCKENZIE RIVER GOLF COURSE	3	14,891.12	1,388,122	2,439,199
2	1118921	MEEKER ROBERT J	1	14,421.41	1,236,390	1,355,486
3	1463948	41496 MCKENZIE LLC	1	13,856.30	1,344,529	1,361,066
4	1013294	BECK RYAN A	1	13,116.15	1,222,643	1,559,560
5	1462304	QUESADA ANN PAULINE BOWERS & ANTHONY A	1	12,534.96	1,114,110	1,114,110
6	1313761	FINNEY JAMES B JR	2	12,091.45	1,073,885	1,182,117
7	1400194	VERIZON COMMUNICATIONS	2	11,716.24	1,086,000	1,086,000
8	1165929	SMITH LIVING TRUST	1	11,524.42	630,938	630,938
9	1423392	CENTURYLINK	5	11,204.11	1,079,000	1,079,000
10	1046595	DILLON GEORGE BURNETTE	1	11,058.88	976,368	991,102

The software application we use to process property tax information in Lane County, Ascend, assigns party numbers to each individual listed on an account. When new records are entered or current records are updated, the system checks for an exact match on the name. If an exact match is found, the same party number is assigned. If no exact match is found, a new party number is assigned.



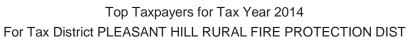
Rank	Party Number	TaxPayer Name	# of Parcels	Tax Amount	Assessed Amt	Market Amt
1	1053068	EMERALD PUD	6	92,259.78	9,483,000	9,483,000
2	1168827	SPRINGFIELD COUNTRY CLUB	6	16,362.29	1,620,636	1,620,636
3	1264299	REID THOMAS S & KAREN G WEISSMAN- REID	2	10,148.89	888,362	1,028,733
4	1338357	GREEN FRIEDA G	14	9,702.75	906,835	1,424,381
5	1178760	THOMPSON JAMES E & LEEANN	1	9,118.91	884,098	959,608
6	1428661	PORTZ JONATHAN J & GINIA A	2	8,907.91	841,982	948,589
7	1193650	WILLAMETTANS INC	2	8,851.75	921,999	1,610,319
8	1425690	CLAEYS DONALD W & KATHLEEN O	1	8,730.05	815,123	821,447
9	1468156	ROBERTA M BOLLING LIVING TRUST	1	8,209.76	813,153	813,153
10	1418529	ALLENDER BRIAN & LAUREL C	1	8,124.17	804,677	804,677

The software application we use to process property tax information in Lane County, Ascend, assigns party numbers to each individual listed on an account. When new records are entered or current records are updated, the system checks for an exact match on the name. If an exact match is found, the same party number is assigned. If no exact match is found, a new party number is assigned.



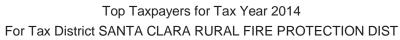
Rank	Party Number	TaxPayer Name	# of Parcels	Tax Amount	Assessed Amt	Market Amt
1	1123154	MONROE GOLF LLC	4	21,851.53	2,330,853	3,698,958
2	1097251	KITCHEN RICHARD C & JEAN M	1	4,569.11	514,673	516,246
3	1458588	HARRIS MICHAEL A & CONNIE S	1	4,271.31	338,197	340,806
4	1365760	MASSEY PAUL W	1	4,087.00	441,118	796,979
5	1388856	HAGEY DAVID E & LAURA	1	4,052.31	455,639	797,553
6	1101879	LANGENDOERFER ANGELA	1	3,580.00	390,242	414,543
7	1071229	HABBESTAD GEORGE D & J M	1	3,285.49	367,961	416,418
8	1176693	TAYLOR FRANK D & LYNDA S	1	3,262.33	352,110	397,353
9	1421237	DRAKE A DALLICE	1	3,220.02	363,334	363,334
10	1126401	MURRAY DONALD E & E A	1	3,190.56	344,363	375,120

The software application we use to process property tax information in Lane County, Ascend, assigns party numbers to each individual listed on an account. When new records are entered or current records are updated, the system checks for an exact match on the name. If an exact match is found, the same party number is assigned. If no exact match is found, a new party number is assigned.



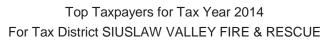
Rank	Party Number	TaxPayer Name	# of Parcels	Tax Amount	Assessed Amt	Market Amt
1	1053068	EMERALD PUD	3	75,271.31	7,571,000	7,571,000
2	1130492	NORTHWEST NATURAL GAS CO	3	27,133.94	2,738,000	2,738,000
3	1116556	MCDOUGAL RICHARD N	2	23,144.31	2,325,429	2,325,429
4	1395860	ZIEMSKI GLENN	1	16,910.53	1,699,090	1,699,090
5	1418564	LIGHT BEARERS MINISTRY	2	16,611.72	2,280,331	2,280,331
6	1361481	SYKES BELLA CASA MHP LLC	1	15,821.78	1,516,019	2,134,918
7	1391778	WILEY MOUNTAIN INC	2	15,437.42	1,551,080	1,551,080
8	1206431	PERSON LEONA M	3	14,802.56	1,466,819	1,511,162
9	1433775	CSC HOLDINGS LLC	5	14,256.19	1,370,837	2,429,133
10	1339067	MCGREGOR HOLDINGS LLC	2	10,462.29	1,042,738	1,066,568

The software application we use to process property tax information in Lane County, Ascend, assigns party numbers to each individual listed on an account. When new records are entered or current records are updated, the system checks for an exact match on the name. If an exact match is found, the same party number is assigned. If no exact match is found, a new party number is assigned.



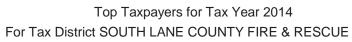
Rank	Party Number	TaxPayer Name	# of Parcels	Tax Amount	Assessed Amt	Market Amt
1	1130492	NORTHWEST NATURAL GAS CO	13	54,276.53	5,448,400	5,448,400
2	1044955	DELTA PROPERTY CO	39	45,226.85	4,203,666	7,300,429
3	1044962	DELTA SAND & GRAVEL INC	1	32,103.53	3,275,001	3,275,001
4	1366147	CEDAR TREE MANAGEMENT COMPANY	2	19,788.97	1,991,433	2,516,116
5	1251315	ATKINS DALE E TE	1	12,714.56	1,069,043	1,637,909
6	1013045	BEAT CLYDE R & NORMA J	12	9,710.87	894,148	1,864,770
7	1423392	CENTURYLINK	8	8,092.85	823,700	823,700
8	1067786	GOSS DARLENE L	1	8,063.09	677,947	1,191,891
9	1466347	SAI GOLDEN FOOD & GAS LLC	1	7,992.98	672,052	1,201,353
10	1044503	DEFOE R MAJOR	1	7,977.49	940,702	1,187,464

The software application we use to process property tax information in Lane County, Ascend, assigns party numbers to each individual listed on an account. When new records are entered or current records are updated, the system checks for an exact match on the name. If an exact match is found, the same party number is assigned. If no exact match is found, a new party number is assigned.



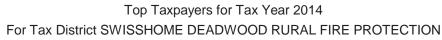
Rank	Party Number	TaxPayer Name	# of Parcels	Tax Amount	Assessed Amt	Market Amt
1	1030269	CENTRAL LINCOLN PUD	23	245,695.57	20,934,000	20,934,000
2	1411819	CHARTER COMMUNICATIONS	4	135,067.94	9,992,900	11,784,901
3	1225849	FRED MEYER STORES INC	1	115,972.61	8,120,080	11,165,945
4	1395935	SPRUCE PARTNERS LLC	16	102,056.00	7,145,677	8,696,503
5	1155476	SAFEWAY INC STORE #363	1	65,233.99	4,567,503	7,765,493
6	1134039	OREGON PACIFIC BANKING CO	4	61,927.44	4,335,988	5,127,895
7	1399084	HANSON ROBERT J	8	44,285.45	3,101,970	4,399,541
8	1468045	RW RAD FLORENCE LLC	1	42,295.52	3,025,641	3,047,805
9	1423392	CENTURYLINK	8	38,217.88	2,841,600	2,841,600
10	1184052	VAN DEVENDER KENNETH J TE	3	36,553.14	2,559,349	4,215,301

The software application we use to process property tax information in Lane County, Ascend, assigns party numbers to each individual listed on an account. When new records are entered or current records are updated, the system checks for an exact match on the name. If an exact match is found, the same party number is assigned. If no exact match is found, a new party number is assigned.



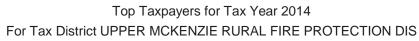
Rank	Party Number	TaxPayer Name	# of Parcels	Tax Amount	Assessed Amt	Market Amt
1	1053068	EMERALD PUD	9	228,009.00	20,133,975	20,150,802
2	1404462	WEYERHAEUSER NR COMPANY	11	199,501.25	19,498,565	19,733,440
3	1236746	WAL-MART REAL ESTATE BUSINESS TRUST	1	168,284.02	9,340,550	15,293,912
4	1130492	NORTHWEST NATURAL GAS CO	10	146,426.45	10,992,000	10,992,000
5	1423392	CENTURYLINK	16	124,567.70	8,535,500	8,535,500
6	1135628	PACIFICORP (PP&L)	13	123,384.79	9,233,000	9,233,000
7	1411819	CHARTER COMMUNICATIONS	4	112,411.25	6,654,500	7,847,833
8	1271845	VILLAGE GREEN RESORT LLC	3	100,632.92	5,841,658	6,670,067
9	1334690	PLISKA INVESTMENTS LLC	28	86,133.13	5,449,736	7,666,290
10	1155475	SAFEWAY INC STORE #1458	3	85,103.47	5,008,961	5,325,252

The software application we use to process property tax information in Lane County, Ascend, assigns party numbers to each individual listed on an account. When new records are entered or current records are updated, the system checks for an exact match on the name. If an exact match is found, the same party number is assigned. If no exact match is found, a new party number is assigned.



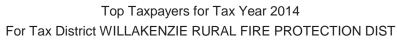
Rank	Party Number	TaxPayer Name	# of Parcels	Tax Amount	Assessed Amt	Market Amt
1	1281847	DIVERSIFIED WOOD RESOURCES LLC	7	14,001.88	1,304,879	1,346,766
2	1174913	SWISSHOME ENTERPRISES INC	4	8,305.79	705,592	930,823
3	1030269	CENTRAL LINCOLN PUD	4	4,417.32	419,000	419,000
4	1261537	DON WILBUR LIMITED PARTNERSHIP	2	4,161.60	375,844	389,626
5	1141439	PIONEER TELEPHONE COOP	2	3,206.34	310,100	310,100
6	1306272	HARRY HERBERT L & KATHERINE L	1	3,058.62	284,372	284,372
7	1152828	ROLLIN JOHN F & JULIE A	2	2,914.66	252,470	293,683
8	1113303	MARY COE UPCHURCH TRUST	1	2,865.34	257,888	276,200
9	1420439	BANGERT RON & MARCIA	1	2,631.69	238,519	238,519
10	1436931	SIMONS THERESA A & JAMES F	1	2,623.83	224,549	253,027

The software application we use to process property tax information in Lane County, Ascend, assigns party numbers to each individual listed on an account. When new records are entered or current records are updated, the system checks for an exact match on the name. If an exact match is found, the same party number is assigned. If no exact match is found, a new party number is assigned.



Rank	Party Number	TaxPayer Name	# of Parcels	Tax Amount	Assessed Amt	Market Amt
1	1446827	INTERNATIONAL SPORTS TRAINING CENTER LLC	1	24,914.16	2,288,726	2,288,726
2	1193369	WILEY MTN INC	2	24,386.21	2,129,705	2,721,190
3	1401730	LOG CABIN LLC	17	20,488.63	1,781,344	2,060,996
4	1280702	SOLOMON KATHY D	2	15,103.06	1,345,381	2,050,108
5	1109734	M & C LLC	41	10,627.22	930,644	1,459,226
6	1407649	DAY HOWARD M	1	10,019.30	871,591	977,569
7	1382076	PERKINS RODNEY C	3	9,702.85	833,736	953,131
8	1365624	HARBICK DARIN & KAIL	1	9,519.45	827,819	1,400,082
9	1462048	LORRAINE L STRAUCH REVOCABLE TRUST	4	8,861.61	769,100	882,893
10	1126260	MURPHY JUDITH P	2	8,748.92	765,492	822,205

The software application we use to process property tax information in Lane County, Ascend, assigns party numbers to each individual listed on an account. When new records are entered or current records are updated, the system checks for an exact match on the name. If an exact match is found, the same party number is assigned. If no exact match is found, a new party number is assigned.



Rank	Party Number	TaxPayer Name	# of Parcels	Tax Amount	Assessed Amt	Market Amt
1	1386036	E S & G LP	3	33,396.64	2,722,826	3,397,614
2	1428943	PARKSIDE MHC LLC	2	30,945.15	2,223,721	3,694,767
3	1461501	PACIFICSOURCE	1	30,147.83	2,549,369	2,549,369
4	1419193	KNIFE RIVER CORPORATION - NORTHWEST	3	29,806.90	2,162,895	2,232,290
5	1130492	NORTHWEST NATURAL GAS CO	5	25,966.82	2,150,500	2,150,500
6	1208420	MUELLER MARY & ENRIQUE RODRIGUEZ	3	22,655.70	1,627,986	2,790,901
7	1377062	CPM DEVELOPMENT CORPORATION	3	21,532.06	1,820,800	1,820,800
8	1130507	NORTHWEST PIPELINE CORP	1	12,444.08	1,052,300	1,052,300
9	1397608	EUGENE SAND CONSTRUCTION INC	1	12,409.19	1,049,350	1,049,350
10	1193269	WILDISH LAND CO	4	11,959.23	875,083	2,003,301

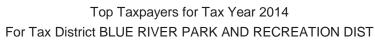
The software application we use to process property tax information in Lane County, Ascend, assigns party numbers to each individual listed on an account. When new records are entered or current records are updated, the system checks for an exact match on the name. If an exact match is found, the same party number is assigned. If no exact match is found, a new party number is assigned.



#### Top Taxpayers for Tax Year 2014 For Tax District ZUMWALT RURAL FIRE PROTECTION DISTRICT


Rank	Party Number	TaxPayer Name	# of Parcels	Tax Amount	Assessed Amt	Market Amt
1	1369527	TOOLSON KAY L	2	14,211.53	1,083,804	1,792,473
2	1251317	WEINER AUSTIN L	2	10,285.07	895,070	1,486,390
3	1413411	SCOTT MARJORIE J	2	10,203.87	815,132	1,138,386
4	1175621	TARDIE KIMBERLY C	1	9,973.30	847,554	947,293
5	1021152	BRAUN DREW H & AVALON A	1	9,406.05	800,919	903,996
6	1034785	COGSWELL CURTIS M & HELEN M	6	8,991.21	773,089	1,196,496
7	1400194	VERIZON COMMUNICATIONS	1	8,614.06	776,000	776,000
8	1383037	HART MERLIN R	1	7,695.25	646,611	750,109
9	1094272	KEEP SCOTT R & SHARON R	3	7,582.14	661,635	709,151
10	1364705	HUEY CHARLES K & SANDRA L	1	7,476.10	300,236	359,848

The software application we use to process property tax information in Lane County, Ascend, assigns party numbers to each individual listed on an account. When new records are entered or current records are updated, the system checks for an exact match on the name. If an exact match is found, the same party number is assigned. If no exact match is found, a new party number is assigned.



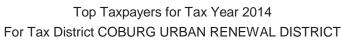
Rank	Party Number	TaxPayer Name	# of Parcels	Tax Amount	Assessed Amt	Market Amt
1	1423392	CENTURYLINK	2	7,157.45	604,800	604,800
2	1407899	EARTH QUEST PARTNERS LLC	1	6,897.62	557,690	872,365
3	1337789	BOYD CLAUDIA	2	6,543.05	518,309	704,384
4	1422609	COSGROVE SUSAN F	1	5,962.74	498,114	498,435
5	1367021	SPADYS ACRES LLC	5	5,434.13	437,049	608,081
6	1446302	ROBSON CLAYTON W	1	5,144.17	428,375	430,047
7	1317687	PARKER CHARLES W	1	4,497.99	358,317	406,020
8	1432146	FIRESTONE MERRICK B	3	4,364.62	367,578	405,052
9	1403532	DOROTHY L BEHM MARITAL TRUST	9	4,183.55	334,236	765,210
10	1416623	CASAD ANTHONY M & JUDITH M	2	4,181.67	352,449	375,967

The software application we use to process property tax information in Lane County, Ascend, assigns party numbers to each individual listed on an account. When new records are entered or current records are updated, the system checks for an exact match on the name. If an exact match is found, the same party number is assigned. If no exact match is found, a new party number is assigned.



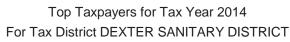
Rank	Party Number	TaxPayer Name	# of Parcels	Tax Amount	Assessed Amt	Market Amt
1	1030269	CENTRAL LINCOLN PUD	40	277,278.78	24,100,000	24,100,000
2	1411819	CHARTER COMMUNICATIONS	6	145,057.44	10,908,100	12,864,221
3	1225849	FRED MEYER STORES INC	1	115,972.61	8,120,080	11,165,945
4	1395935	SPRUCE PARTNERS LLC	16	102,056.00	7,145,677	8,696,503
5	1416797	ON PAR PROPERTIES LLC	78	65,810.58	4,898,439	7,628,761
6	1408114	COLUMBIA STATE BANK	110	65,692.48	4,928,117	5,331,590
7	1155476	SAFEWAY INC STORE #363	1	65,233.99	4,567,503	7,765,493
8	1134039	OREGON PACIFIC BANKING CO	4	61,927.44	4,335,988	5,127,895
9	1159597	SEA LION CAVES	4	49,006.64	5,526,924	5,640,922
10	1423392	CENTURYLINK	15	47,254.52	3,698,600	3,698,600

The software application we use to process property tax information in Lane County, Ascend, assigns party numbers to each individual listed on an account. When new records are entered or current records are updated, the system checks for an exact match on the name. If an exact match is found, the same party number is assigned. If no exact match is found, a new party number is assigned.



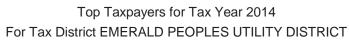
Rank	Party Number	TaxPayer Name	# of Parcels	Tax Amount	Assessed Amt	Market Amt
1	1263924	4710 LLC	6	246,182.77	17,069,055	17,069,055
2	1430928	LOJO PROPERTIES LLC	3	120,219.29	8,330,223	8,330,223
3	1158345	SCHOELLHORN ENTERPRISES INC	4	91,275.92	6,324,682	6,324,682
4	1317494	GEORGIA 01 LLC	2	67,803.01	4,578,715	5,300,986
5	1284376	COBURG 5 LLC	7	61,487.32	3,926,018	8,038,600
6	1181338	TRIAD MACHINERY INC	3	58,619.59	3,929,062	5,764,120
7	1465699	PACIFIC DETROIT REALTY LLC	3	50,686.48	3,279,489	4,511,032
8	1079066	HERTZ EQUIPMENT RENTAL CORP	1	44,746.81	3,100,592	3,100,592
9	1259581	PAUL D WILLIAMS LLC	4	40,929.95	2,613,412	6,057,427
10	1441729	MT VERNON SEAFOODS LLC	8	35,194.46	2,247,196	5,951,164

The software application we use to process property tax information in Lane County, Ascend, assigns party numbers to each individual listed on an account. When new records are entered or current records are updated, the system checks for an exact match on the name. If an exact match is found, the same party number is assigned. If no exact match is found, a new party number is assigned.



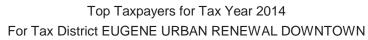
Rank	Party Number	TaxPayer Name	# of Parcels	Tax Amount	Assessed Amt	Market Amt
1	1304708	ROY & JEANNE GOOD JOINT REVOCABLE LIV TR	1	8,461.87	325,328	353,369
2	1437642	SHEPARD INVESTMENT GROUP LLC	1	8,231.79	731,819	1,019,805
3	1121377	MILLER MICHAEL P	7	4,672.07	422,046	527,845
4	1221384	WEBB LOUIS M JR & LINDA V	1	4,288.85	381,285	630,220
5	1189388	WEBB LOUIS M JR & LINDA V	2	3,943.83	350,634	491,873
6	1126343	MURPHY TIMOTHY W	1	3,523.95	321,350	334,292
7	1097535	KLEST JOHN J & SHEILA M	2	3,511.52	195,647	325,786
8	1053068	EMERALD PUD	1	3,487.76	324,000	324,000
9	1459433	CORP MARJORIE MAY ESTATE OF	3	3,277.97	217,306	251,097
10	1275138	MACIAS ROBERT EUGENE	2	3,177.61	291,980	410,802

The software application we use to process property tax information in Lane County, Ascend, assigns party numbers to each individual listed on an account. When new records are entered or current records are updated, the system checks for an exact match on the name. If an exact match is found, the same party number is assigned. If no exact match is found, a new party number is assigned.



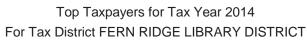
Rank	Party Number	TaxPayer Name	# of Parcels	Tax Amount	Assessed Amt	Market Amt
1	1053068	EMERALD PUD	86	937,030.53	88,994,975	89,011,802
2	1253045	WEYERHAEUSER COMPANY	411	267,066.99	30,045,433	57,574,636
3	1263924	4710 LLC	6	246,182.77	17,069,055	17,069,055
4	1130492	NORTHWEST NATURAL GAS CO	36	239,137.74	21,364,400	21,364,400
5	1404462	WEYERHAEUSER NR COMPANY	11	205,690.21	19,851,081	20,294,619
6	1448969	LU LU LLC	2	133,828.03	7,580,991	7,930,900
7	1208942	JOHNSON CRUSHERS INTERNATIONAL INC	6	126,441.35	12,147,436	12,332,671
8	1430928	LOJO PROPERTIES LLC	3	120,219.29	8,330,223	8,330,223
9	1427463	LEE RONALD E	5	112,223.34	7,412,710	8,186,388
10	1435198	SENECA NOTI LLC	18	107,018.18	9,347,213	9,826,682

The software application we use to process property tax information in Lane County, Ascend, assigns party numbers to each individual listed on an account. When new records are entered or current records are updated, the system checks for an exact match on the name. If an exact match is found, the same party number is assigned. If no exact match is found, a new party number is assigned.



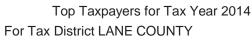
Rank	Party Number	TaxPayer Name	# of Parcels	Tax Amount	Assessed Amt	Market Amt
1	1411830	COMCAST CORPORATION	1	2,396,987.22	128,755,900	170,882,856
2	1359672	VALLEY RIVER CENTER	13	1,977,308.75	113,970,174	134,717,434
3	1437642	SHEPARD INVESTMENT GROUP LLC	83	1,175,664.19	64,685,823	91,237,520
4	1400194	VERIZON COMMUNICATIONS	5	1,113,849.91	65,799,000	65,799,000
5	1230342	MCKAY INVESTMENT COMPANY LLC	8	1,042,453.03	56,942,365	86,841,312
6	1312855	CHASE VILLAGE LLC	3	712,422.26	37,585,917	53,643,011
7	1423392	CENTURYLINK	6	699,376.24	41,192,500	41,192,500
8	1122943	MOLECULAR PROBES INC	9	616,933.70	36,294,736	36,523,115
9	1270654	HYNIX SEMICONDUCTOR MFG AMERICA INC	8	594,169.22	34,903,780	36,746,959
10	1130492	NORTHWEST NATURAL GAS CO	7	590,860.80	34,825,400	34,825,400

The software application we use to process property tax information in Lane County, Ascend, assigns party numbers to each individual listed on an account. When new records are entered or current records are updated, the system checks for an exact match on the name. If an exact match is found, the same party number is assigned. If no exact match is found, a new party number is assigned.



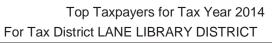
Rank	Party Number	TaxPayer Name	# of Parcels	Tax Amount	Assessed Amt	Market Amt
1	1448969	LU LU LLC	2	133,828.03	7,580,991	7,930,900
2	1440461	OXBOW TIMBER I LLC	122	116,773.95	10,930,954	18,919,265
3	1053068	EMERALD PUD	9	100,820.79	7,890,000	7,890,000
4	1435198	SENECA NOTI LLC	17	91,885.96	7,732,125	8,211,594
5	1382259	ATR LAND LLC	34	90,121.24	5,024,028	9,075,379
6	1334741	SHALIMAR MOBILE HOME PARK LLC	2	42,793.75	2,315,892	3,618,062
7	1057190	FERN RIDGE SHORES LLC	3	39,415.58	3,166,818	4,386,558
8	1433067	HOLTE ARDIS	2	35,743.59	1,946,361	2,214,669
9	1328239	TIMBERLINE PROPERTY INVESTMENTS LLC	6	35,666.16	1,932,040	2,286,577
10	1301093	HAMMER-VENETA LLC	1	33,782.18	1,828,208	3,463,638

The software application we use to process property tax information in Lane County, Ascend, assigns party numbers to each individual listed on an account. When new records are entered or current records are updated, the system checks for an exact match on the name. If an exact match is found, the same party number is assigned. If no exact match is found, a new party number is assigned.



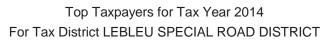
Rank	Party Number	TaxPayer Name	# of Parcels	Tax Amount	Assessed Amt	Market Amt
1	1400229	IP EAT THREE LLC	23	5,331,878.91	228,476,859	229,937,529
2	1411830	COMCAST CORPORATION	8	3,223,396.82	176,044,000	233,642,897
3	1359672	VALLEY RIVER CENTER	13	1,977,308.75	113,970,174	134,717,434
4	1437642	SHEPARD INVESTMENT GROUP LLC	252	1,759,231.44	98,082,566	136,250,812
5	1175003	SYMANTEC CORPORATION	3	1,579,787.43	87,644,726	87,644,726
6	1130492	NORTHWEST NATURAL GAS CO	94	1,371,081.40	95,204,300	95,204,300
7	1400194	VERIZON COMMUNICATIONS	51	1,323,686.74	83,286,000	83,286,000
8	1423392	CENTURYLINK	186	1,315,709.25	83,555,900	83,555,900
9	1138124	PEACEHEALTH	49	1,173,163.41	576,439,615	941,005,164
10	1253045	WEYERHAEUSER COMPANY	1475	1,153,302.89	128,945,883	231,143,372

The software application we use to process property tax information in Lane County, Ascend, assigns party numbers to each individual listed on an account. When new records are entered or current records are updated, the system checks for an exact match on the name. If an exact match is found, the same party number is assigned. If no exact match is found, a new party number is assigned.



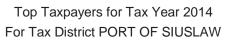
Rank	Party Number	TaxPayer Name	# of Parcels	Tax Amount	Assessed Amt	Market Amt
1	1334690	PLISKA INVESTMENTS LLC	28	86,133.13	5,449,736	7,666,290
2	1423392	CENTURYLINK	9	81,271.46	5,714,400	5,714,400
3	1053068	EMERALD PUD	5	78,308.70	5,955,000	5,955,000
4	1130492	NORTHWEST NATURAL GAS CO	5	52,787.53	3,772,000	3,772,000
5	1130507	NORTHWEST PIPELINE CORP	3	46,628.61	3,476,400	3,476,400
6	1135628	PACIFICORP (PP&L)	6	46,182.46	3,546,000	3,546,000
7	1411819	CHARTER COMMUNICATIONS	1	42,680.29	2,673,500	3,152,932
8	1224388	MALK LLC	4	41,648.28	2,608,855	5,301,905
9	1316983	SAFARI ENTERPRISES INC	2	40,387.09	2,529,368	4,801,689
10	1060094	FOSTER FOODS OF OREGON INC	5	38,778.83	3,017,550	3,124,095

The software application we use to process property tax information in Lane County, Ascend, assigns party numbers to each individual listed on an account. When new records are entered or current records are updated, the system checks for an exact match on the name. If an exact match is found, the same party number is assigned. If no exact match is found, a new party number is assigned.



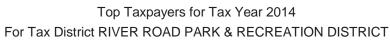
Rank	Party Number	TaxPayer Name	# of Parcels	Tax Amount	Assessed Amt	Market Amt
1	1241898	KING EDWARD JAMES	3	6,813.10	619,943	896,517
2	1231004	LACEFIELD WILLIAM R & PATRICIA E	2	5,211.69	437,598	562,760
3	1246857	HEDBERG CONSTANCE A & LAWRENCE E	1	5,136.21	477,870	539,589
4	1008628	AUSTIN DOUGLAS J	2	4,163.77	340,867	430,552
5	1239504	WILHARDT LIESL K	2	3,829.61	355,457	410,752
6	1155925	SAMSELL ANN GROVE	1	3,034.64	231,286	364,602
7	1266072	CARTER RICHARD	2	3,031.47	269,686	365,561
8	1444593	CARPENTER GLEN & FRITZ SANDRA M	2	3,000.88	234,140	474,140
9	1409358	NATHAN & ROBIN PHILIPS FAMILY TRUST	1	2,969.22	238,773	306,315
10	1079525	HICKS TED G & MARGARET A	2	2,655.21	202,706	291,777

The software application we use to process property tax information in Lane County, Ascend, assigns party numbers to each individual listed on an account. When new records are entered or current records are updated, the system checks for an exact match on the name. If an exact match is found, the same party number is assigned. If no exact match is found, a new party number is assigned.



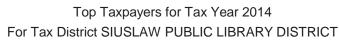
Rank	Party Number	TaxPayer Name	# of Parcels	Tax Amount	Assessed Amt	Market Amt
1	1030269	CENTRAL LINCOLN PUD	46	285,783.44	24,959,000	24,959,000
2	1440461	OXBOW TIMBER I LLC	305	238,595.28	24,072,102	41,406,369
3	1411819	CHARTER COMMUNICATIONS	6	145,057.44	10,908,100	12,864,221
4	1225849	FRED MEYER STORES INC	1	115,972.61	8,120,080	11,165,945
5	1253045	WEYERHAEUSER COMPANY	187	104,927.89	11,487,872	22,247,731
6	1395935	SPRUCE PARTNERS LLC	16	102,056.00	7,145,677	8,696,503
7	1245202	KING ESTATE WINERY LIMITED PRTSHP 99%	7	69,175.62	8,632,416	11,344,953
8	1416797	ON PAR PROPERTIES LLC	78	65,810.58	4,898,439	7,628,761
9	1408114	COLUMBIA STATE BANK	110	65,692.48	4,928,117	5,331,590
10	1387841	ROSBORO LLC	115	65,638.33	7,340,391	12,791,360

The software application we use to process property tax information in Lane County, Ascend, assigns party numbers to each individual listed on an account. When new records are entered or current records are updated, the system checks for an exact match on the name. If an exact match is found, the same party number is assigned. If no exact match is found, a new party number is assigned.



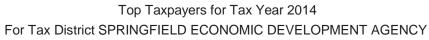
Rank	Party Number	TaxPayer Name	# of Parcels	Tax Amount	Assessed Amt	Market Amt
1	1423392	CENTURYLINK	4	82,801.45	5,678,800	5,678,800
2	1130492	NORTHWEST NATURAL GAS CO	4	66,904.39	4,605,000	4,605,000
3	1379248	GREYSTONE PROPERTIES LLC	9	43,815.99	2,628,054	4,049,653
4	1437642	SHEPARD INVESTMENT GROUP LLC	10	25,939.95	1,704,285	1,922,032
5	1150852	RIVER ROAD PROPERTIES LLC	1	17,745.29	1,064,351	1,893,340
6	1182501	TUSKI BRIAN J	6	16,440.41	1,057,568	1,367,123
7	1108900	LUJAN MARIA A & MELCHOR	4	12,647.16	758,569	1,360,089
8	1320108	KOURT LLC	5	11,966.03	792,130	875,220
9	1074036	HARDWICK CLAUDIA	5	11,938.83	800,091	866,900
10	1048527	DOWNS SUSAN LOUISE	1	9,863.18	244,348	397,224

The software application we use to process property tax information in Lane County, Ascend, assigns party numbers to each individual listed on an account. When new records are entered or current records are updated, the system checks for an exact match on the name. If an exact match is found, the same party number is assigned. If no exact match is found, a new party number is assigned.



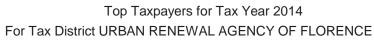
Rank	Party Number	TaxPayer Name	# of Parcels	Tax Amount	Assessed Amt	Market Amt
1	1030269	CENTRAL LINCOLN PUD	31	254,001.60	21,682,000	21,682,000
2	1411819	CHARTER COMMUNICATIONS	2	119,152.60	8,506,900	10,032,420
3	1225849	FRED MEYER STORES INC	1	115,972.61	8,120,080	11,165,945
4	1395935	SPRUCE PARTNERS LLC	16	102,056.00	7,145,677	8,696,503
5	1416797	ON PAR PROPERTIES LLC	78	65,810.58	4,898,439	7,628,761
6	1408114	COLUMBIA STATE BANK	110	65,692.48	4,928,117	5,331,590
7	1155476	SAFEWAY INC STORE #363	1	65,233.99	4,567,503	7,765,493
8	1134039	OREGON PACIFIC BANKING CO	4	61,927.44	4,335,988	5,127,895
9	1423392	CENTURYLINK	7	44,494.73	3,422,400	3,422,400
10	1399084	HANSON ROBERT J	8	44,285.45	3,101,970	4,399,541

The software application we use to process property tax information in Lane County, Ascend, assigns party numbers to each individual listed on an account. When new records are entered or current records are updated, the system checks for an exact match on the name. If an exact match is found, the same party number is assigned. If no exact match is found, a new party number is assigned.



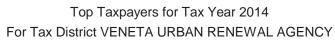
Rank	Party Number	TaxPayer Name	# of Parcels	Tax Amount	Assessed Amt	Market Amt
1	1400229	IP EAT THREE LLC	20	5,331,253.39	228,408,199	229,794,127
2	1175003	SYMANTEC CORPORATION	3	1,579,787.43	87,644,726	87,644,726
3	1063845	GATEWAY MALL PARTNERS	5	1,027,391.95	58,141,526	80,659,238
4	1411830	COMCAST CORPORATION	2	768,316.37	42,310,500	56,153,846
5	1138124	PEACEHEALTH	25	712,927.16	392,493,343	690,379,674
6	1365794	UNITED STATES BAKERY	11	634,002.53	35,012,817	35,589,924
7	1391914	RC SPRINGFIELD 2007 LLC	1	520,820.74	25,603,977	43,122,506
8	1437642	SHEPARD INVESTMENT GROUP LLC	145	520,163.61	28,909,543	38,259,328
9	1368105	ROSBORO LLC	3	507,599.35	29,090,455	29,090,455
10	1346547	SYMANTEC CORPORATION	1	499,632.33	25,862,747	28,245,794

The software application we use to process property tax information in Lane County, Ascend, assigns party numbers to each individual listed on an account. When new records are entered or current records are updated, the system checks for an exact match on the name. If an exact match is found, the same party number is assigned. If no exact match is found, a new party number is assigned.



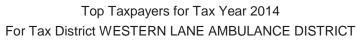
Rank	Party Number	TaxPayer Name	# of Parcels	Tax Amount	Assessed Amt	Market Amt
1	1225849	FRED MEYER STORES INC	1	115,972.61	8,120,080	11,165,945
2	1411819	CHARTER COMMUNICATIONS	1	110,899.85	7,764,900	9,157,359
3	1395935	SPRUCE PARTNERS LLC	16	102,056.00	7,145,677	8,696,503
4	1030269	CENTRAL LINCOLN PUD	9	96,277.74	6,896,000	6,896,000
5	1416797	ON PAR PROPERTIES LLC	78	65,810.58	4,898,439	7,628,761
6	1408114	COLUMBIA STATE BANK	110	65,692.48	4,928,117	5,331,590
7	1155476	SAFEWAY INC STORE #363	1	65,233.99	4,567,503	7,765,493
8	1134039	OREGON PACIFIC BANKING CO	4	61,927.44	4,335,988	5,127,895
9	1399084	HANSON ROBERT J	8	44,285.45	3,101,970	4,399,541
10	1468045	RW RAD FLORENCE LLC	1	42,295.52	3,025,641	3,047,805

The software application we use to process property tax information in Lane County, Ascend, assigns party numbers to each individual listed on an account. When new records are entered or current records are updated, the system checks for an exact match on the name. If an exact match is found, the same party number is assigned. If no exact match is found, a new party number is assigned.



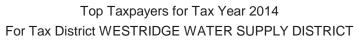
Rank	Party Number	TaxPayer Name	# of Parcels	Tax Amount	Assessed Amt	Market Amt
1	1448969	LU LU LLC	2	133,828.03	7,580,991	7,930,900
2	1382259	ATR LAND LLC	33	88,952.63	4,930,711	8,868,635
3	1334741	SHALIMAR MOBILE HOME PARK LLC	2	42,793.75	2,315,892	3,618,062
4	1433067	HOLTE ARDIS	2	35,743.59	1,946,361	2,214,669
5	1328239	TIMBERLINE PROPERTY INVESTMENTS LLC	6	35,666.16	1,932,040	2,286,577
6	1301093	HAMMER-VENETA LLC	1	33,782.18	1,828,208	3,463,638
7	1353855	HOLTE ARDIS L	2	25,311.92	1,472,102	1,472,102
8	1423392	CENTURYLINK	4	25,200.32	1,465,800	1,465,800
9	1053068	EMERALD PUD	5	24,817.78	1,446,000	1,446,000
10	1403286	HAYDEN HOMES LLC	11	24,202.79	1,320,218	2,537,157

The software application we use to process property tax information in Lane County, Ascend, assigns party numbers to each individual listed on an account. When new records are entered or current records are updated, the system checks for an exact match on the name. If an exact match is found, the same party number is assigned. If no exact match is found, a new party number is assigned.



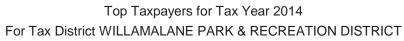
Rank	Party Number	TaxPayer Name	# of Parcels	Tax Amount	Assessed Amt	Market Amt
1	1030269	CENTRAL LINCOLN PUD	49	291,943.48	25,661,000	25,661,000
2	1411819	CHARTER COMMUNICATIONS	6	145,057.44	10,908,100	12,864,221
3	1225849	FRED MEYER STORES INC	1	115,972.61	8,120,080	11,165,945
4	1395935	SPRUCE PARTNERS LLC	16	102,056.00	7,145,677	8,696,503
5	1416797	ON PAR PROPERTIES LLC	78	65,810.58	4,898,439	7,628,761
6	1408114	COLUMBIA STATE BANK	110	65,692.48	4,928,117	5,331,590
7	1155476	SAFEWAY INC STORE #363	1	65,233.99	4,567,503	7,765,493
8	1134039	OREGON PACIFIC BANKING CO	4	61,927.44	4,335,988	5,127,895
9	1387841	ROSBORO LLC	109	60,572.11	6,861,672	11,990,340
10	1444759	NEW GROWTH LLC	118	53,422.99	4,696,064	11,776,137

The software application we use to process property tax information in Lane County, Ascend, assigns party numbers to each individual listed on an account. When new records are entered or current records are updated, the system checks for an exact match on the name. If an exact match is found, the same party number is assigned. If no exact match is found, a new party number is assigned.



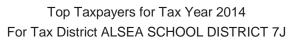
Rank	Party Number	TaxPayer Name	# of Parcels	Tax Amount	Assessed Amt	Market Amt
1	1448713	CRIST DONALD J	2	1,639.43	161,553	175,028
2	1466417	HANSEN JO ANNE S	1	1,527.74	150,961	150,961
3	1310515	DEAN DENISE R	1	1,385.21	136,877	136,877
4	1357731	TAYLOR-MINER ANDREA G & KELLY D	1	1,365.95	134,976	134,976
5	1355668	HOWELL ROBERT L	1	1,351.07	133,506	133,506
6	1462735	STEVENS JANICE M	1	1,341.40	132,549	132,549
7	1450216	DENNIS DEBRA A	1	1,339.38	132,350	132,350
8	1265576	BAILEY JULIE L	1	1,329.76	129,527	133,317
9	1271411	FROHMUTH LAWRENCE TE/FROHMUTH N RUTH TE	1	1,289.13	127,384	127,384
10	1260886	CARTER ALAN A & SAMANTHA	1	1,251.71	123,687	123,687

The software application we use to process property tax information in Lane County, Ascend, assigns party numbers to each individual listed on an account. When new records are entered or current records are updated, the system checks for an exact match on the name. If an exact match is found, the same party number is assigned. If no exact match is found, a new party number is assigned.



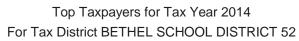
Rank	Party Number	TaxPayer Name	# of Parcels	Tax Amount	Assessed Amt	Market Amt
1	1400229	IP EAT THREE LLC	20	5,331,253.39	228,408,199	229,794,127
2	1175003	SYMANTEC CORPORATION	3	1,579,787.43	87,644,726	87,644,726
3	1063845	GATEWAY MALL PARTNERS	5	1,027,391.95	58,141,526	80,659,238
4	1411830	COMCAST CORPORATION	2	768,316.37	42,310,500	56,153,846
5	1138124	PEACEHEALTH	25	712,927.16	392,493,343	690,379,674
6	1365794	UNITED STATES BAKERY	11	634,002.53	35,012,817	35,589,924
7	1391914	RC SPRINGFIELD 2007 LLC	1	520,820.74	25,603,977	43,122,506
8	1437642	SHEPARD INVESTMENT GROUP LLC	145	520,163.61	28,909,543	38,259,328
9	1368105	ROSBORO LLC	3	507,599.35	29,090,455	29,090,455
10	1346547	SYMANTEC CORPORATION	1	499,632.33	25,862,747	28,245,794

The software application we use to process property tax information in Lane County, Ascend, assigns party numbers to each individual listed on an account. When new records are entered or current records are updated, the system checks for an exact match on the name. If an exact match is found, the same party number is assigned. If no exact match is found, a new party number is assigned.



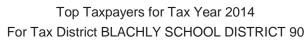
Rank	Party Number	TaxPayer Name	# of Parcels	Tax Amount	Assessed Amt	Market Amt
1	1253045	WEYERHAEUSER COMPANY	10	5,557.63	759,187	1,270,095
2	1453581	DENTON TERRI	2	1,997.66	261,301	312,785
3	1325028	OLSEN JANET A	1	1,546.19	187,661	277,462
4	1429845	LOBSTER VALLEY RESOURCES LLC	2	726.30	76,652	128,111
5	1312583	PANGAEA PACIFIC TIMBERLANDS LLC	3	683.46	56,608	256,452
6	1078253	HENDRIX ENTERPRISES	1	598.46	69,341	116,017
7	1299641	AM FM OF SAN DIEGO INC	3	536.05	77,301	77,301
8	1372019	HENDRIX RAYMOND K & PATRICIA M	1	518.61	58,305	95,612
9	1461546	BICOASTAL WILLAMETTE VALLEY MEDIA	1	434.71	62,687	62,687
10	1132722	OLSEN RICHARD L & JANET A	1	249.49	35,112	35,112

The software application we use to process property tax information in Lane County, Ascend, assigns party numbers to each individual listed on an account. When new records are entered or current records are updated, the system checks for an exact match on the name. If an exact match is found, the same party number is assigned. If no exact match is found, a new party number is assigned.



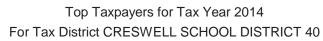
Rank	Party Number	TaxPayer Name	# of Parcels	Tax Amount	Assessed Amt	Market Amt
1	1400194	VERIZON COMMUNICATIONS	3	938,205.54	55,487,000	55,487,000
2	1437642	SHEPARD INVESTMENT GROUP LLC	53	461,026.15	26,769,705	35,779,751
3	1404462	WEYERHAEUSER NR COMPANY	10	421,919.25	23,253,631	26,869,595
4	1160801	SFPP LP	20	344,249.14	30,791,338	31,414,547
5	1389696	HERON MEADOWS APARTMENTS NW LLC	1	322,443.30	18,688,140	28,384,329
6	1382357	DATALOGIC SCANNING INC	6	289,964.57	17,136,137	17,196,716
7	1175319	TAFT GROUP I INC	2	267,837.17	15,525,408	21,291,294
8	1160295	SENECA SAWMILL CO	13	265,914.98	23,837,034	24,720,568
9	1390150	FLAKEBOARD AMERICA LTD	4	251,201.39	14,846,793	14,955,191
10	1119877	METROPOLITAN LIFE INS CO	3	235,169.78	13,706,996	26,711,229

The software application we use to process property tax information in Lane County, Ascend, assigns party numbers to each individual listed on an account. When new records are entered or current records are updated, the system checks for an exact match on the name. If an exact match is found, the same party number is assigned. If no exact match is found, a new party number is assigned.



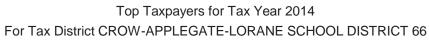
Rank	Party Number	TaxPayer Name	# of Parcels	Tax Amount	Assessed Amt	Market Amt
1	1253045	WEYERHAEUSER COMPANY	98	42,976.10	5,137,983	9,777,527
2	1465864	CIRCLE OF CHILDREN	3	25,272.97	2,255,376	2,820,850
3	1141439	PIONEER TELEPHONE COOP	6	7,925.81	800,000	800,000
4	1469428	BEDACHT FAMILY TRUST	3	5,529.11	187,350	356,101
5	1153204	ROSBORO LUMBER COMPANY LLC	6	4,777.63	577,777	967,660
6	1425799	EAGLE COVE PROPERTIES LLC	7	4,393.73	456,077	569,348
7	1249270	MCVAY HAZEL A TE	9	3,784.01	332,533	1,450,178
8	1351423	GEE DANIEL T	2	3,658.40	325,550	502,025
9	1455957	GAMACHE NATHAN & SARA	3	3,551.03	352,179	390,586
10	1090371	JOHNSON DAVID ALAN & JANET M	1	3,492.58	335,821	335,821

The software application we use to process property tax information in Lane County, Ascend, assigns party numbers to each individual listed on an account. When new records are entered or current records are updated, the system checks for an exact match on the name. If an exact match is found, the same party number is assigned. If no exact match is found, a new party number is assigned.



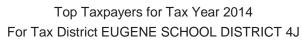
Rank	Party Number	TaxPayer Name	# of Parcels	Tax Amount	Assessed Amt	Market Amt
1	1334690	PLISKA INVESTMENTS LLC	28	86,133.13	5,449,736	7,666,290
2	1423392	CENTURYLINK	9	81,271.46	5,714,400	5,714,400
3	1053068	EMERALD PUD	5	78,308.70	5,955,000	5,955,000
4	1130492	NORTHWEST NATURAL GAS CO	5	52,787.53	3,772,000	3,772,000
5	1130507	NORTHWEST PIPELINE CORP	3	46,628.61	3,476,400	3,476,400
6	1135628	PACIFICORP (PP&L)	6	46,182.46	3,546,000	3,546,000
7	1411819	CHARTER COMMUNICATIONS	2	45,456.05	2,892,000	3,410,615
8	1224388	MALK LLC	4	41,648.28	2,608,855	5,301,905
9	1316983	SAFARI ENTERPRISES INC	2	40,387.09	2,529,368	4,801,689
10	1060094	FOSTER FOODS OF OREGON INC	5	38,778.83	3,017,550	3,124,095

The software application we use to process property tax information in Lane County, Ascend, assigns party numbers to each individual listed on an account. When new records are entered or current records are updated, the system checks for an exact match on the name. If an exact match is found, the same party number is assigned. If no exact match is found, a new party number is assigned.



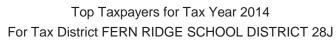
Rank	Party Number	TaxPayer Name	# of Parcels	Tax Amount	Assessed Amt	Market Amt
1	1440461	OXBOW TIMBER I LLC	195	158,712.02	16,502,029	29,320,419
2	1245202	KING ESTATE WINERY LIMITED PRTSHP 99%	9	69,550.64	8,647,109	11,481,971
3	1253045	WEYERHAEUSER COMPANY	77	56,716.91	5,910,582	11,362,271
4	1359343	VAUGHN LAND LLC	3	53,517.81	5,293,317	5,300,086
5	1053068	EMERALD PUD	5	21,739.86	2,303,000	2,303,000
6	1261335	KING ESTATE WINERY LP	2	16,940.35	2,299,570	2,301,540
7	1021858	BRIGGS HILL INVESTMENTS INC	2	16,454.13	1,377,909	1,385,406
8	1467033	LORANE HERITAGE LLC	4	12,957.02	1,066,310	1,583,236
9	1459755	KESTER SHARON K	6	12,265.79	1,227,067	3,146,414
10	1468093	DOUGLAS COUNTY FOREST PRODUCTS	2	11,228.55	252,204	433,004

The software application we use to process property tax information in Lane County, Ascend, assigns party numbers to each individual listed on an account. When new records are entered or current records are updated, the system checks for an exact match on the name. If an exact match is found, the same party number is assigned. If no exact match is found, a new party number is assigned.



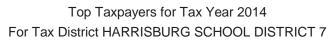
Rank	Party Number	TaxPayer Name	# of Parcels	Tax Amount	Assessed Amt	Market Amt
1	1411830	COMCAST CORPORATION	2	2,397,058.73	128,761,900	170,890,819
2	1359672	VALLEY RIVER CENTER	13	1,977,308.75	113,970,174	134,717,434
3	1175003	SYMANTEC CORPORATION	3	1,579,787.43	87,644,726	87,644,726
4	1138124	PEACEHEALTH	40	1,143,227.89	574,663,262	937,864,126
5	1230342	MCKAY INVESTMENT COMPANY LLC	8	1,042,453.03	56,942,365	86,841,312
6	1423392	CENTURYLINK	37	778,141.44	47,275,400	47,275,400
7	1437642	SHEPARD INVESTMENT GROUP LLC	47	761,127.22	40,932,489	59,792,792
8	1312855	CHASE VILLAGE LLC	3	712,422.26	37,585,917	53,643,011
9	1130492	NORTHWEST NATURAL GAS CO	30	672,456.81	44,276,200	44,276,200
10	1365794	UNITED STATES BAKERY	11	634,002.53	35,012,817	35,589,924

The software application we use to process property tax information in Lane County, Ascend, assigns party numbers to each individual listed on an account. When new records are entered or current records are updated, the system checks for an exact match on the name. If an exact match is found, the same party number is assigned. If no exact match is found, a new party number is assigned.



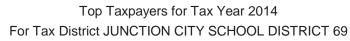
Rank	Party Number	TaxPayer Name	# of Parcels	Tax Amount	Assessed Amt	Market Amt
1	1448969	LU LU LLC	2	133,828.03	7,580,991	7,930,900
2	1440461	OXBOW TIMBER I LLC	122	116,773.95	10,930,954	18,919,265
3	1053068	EMERALD PUD	9	100,820.79	7,890,000	7,890,000
4	1435198	SENECA NOTI LLC	17	91,885.96	7,732,125	8,211,594
5	1382259	ATR LAND LLC	34	90,121.24	5,024,028	9,075,379
6	1334741	SHALIMAR MOBILE HOME PARK LLC	2	42,793.75	2,315,892	3,618,062
7	1057190	FERN RIDGE SHORES LLC	3	39,415.58	3,166,818	4,386,558
8	1433067	HOLTE ARDIS	2	35,743.59	1,946,361	2,214,669
9	1328239	TIMBERLINE PROPERTY INVESTMENTS LLC	6	35,666.16	1,932,040	2,286,577
10	1301093	HAMMER-VENETA LLC	1	33,782.18	1,828,208	3,463,638

The software application we use to process property tax information in Lane County, Ascend, assigns party numbers to each individual listed on an account. When new records are entered or current records are updated, the system checks for an exact match on the name. If an exact match is found, the same party number is assigned. If no exact match is found, a new party number is assigned.



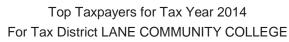
Rank	Party Number	TaxPayer Name	# of Parcels	Tax Amount	Assessed Amt	Market Amt
1	1053068	EMERALD PUD	3	34,707.34	3,451,000	3,451,000
2	1076640	HAYWORTH FAMILY LTD PTRSHP	11	17,887.43	1,695,003	3,859,258
3	1130507	NORTHWEST PIPELINE CORP	1	17,319.84	1,736,500	1,736,500
4	1468905	VALLEY FRESH FOOD INC	2	12,460.76	1,219,703	1,506,225
5	1470637	MORTON JEFFREY	2	7,533.08	713,820	980,265
6	1110628	MAGNUSON NORMAN D & DEBRA K	1	7,262.90	728,183	728,183
7	1314644	DETERING WALLACE GLEN	9	5,981.22	542,326	1,786,848
8	1298019	HESCOCK KYLE V & LISA B	1	5,893.96	558,326	655,898
9	1379571	CLARK JANET K	2	5,825.94	530,407	759,299
10	1199750	ZELLNER GEO & EMILY K	1	5,283.64	506,100	765,974

The software application we use to process property tax information in Lane County, Ascend, assigns party numbers to each individual listed on an account. When new records are entered or current records are updated, the system checks for an exact match on the name. If an exact match is found, the same party number is assigned. If no exact match is found, a new party number is assigned.



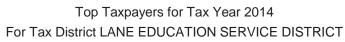
Rank	Party Number	TaxPayer Name	# of Parcels	Tax Amount	Assessed Amt	Market Amt
1	1053068	EMERALD PUD	16	155,641.03	16,190,000	16,190,000
2	1468574	JC-BIOMETHANE LLC	3	147,239.89	15,573,682	16,746,607
3	1427463	LEE RONALD E	5	112,223.34	7,412,710	8,186,388
4	1224271	MID-VALLEY PROPERTIES OF OREGON LLC	1	97,300.37	6,246,012	9,715,535
5	1130492	NORTHWEST NATURAL GAS CO	19	64,781.87	5,497,700	5,497,700
6	1402526	LEE ROBERT B	5	63,779.07	4,191,776	4,225,297
7	1455486	FC RANGER RE JUNCTION CITY (OR) LLC	1	61,583.68	4,022,282	4,131,149
8	1155477	SAFEWAY INC STORE #386	2	60,413.08	3,878,102	5,249,705
9	1160831	SHADOW HILLS COUNTRY CLUB	2	59,449.38	5,225,687	6,586,002
10	1411830	COMCAST CORPORATION	2	57,456.46	4,921,000	6,531,076

The software application we use to process property tax information in Lane County, Ascend, assigns party numbers to each individual listed on an account. When new records are entered or current records are updated, the system checks for an exact match on the name. If an exact match is found, the same party number is assigned. If no exact match is found, a new party number is assigned.



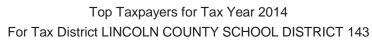
Rank	Party Number	TaxPayer Name	# of Parcels	Tax Amount	Assessed Amt	Market Amt
1	1400229	IP EAT THREE LLC	23	5,331,878.91	228,476,859	229,937,529
2	1411830	COMCAST CORPORATION	8	3,223,396.82	176,044,000	233,642,897
3	1359672	VALLEY RIVER CENTER	13	1,977,308.75	113,970,174	134,717,434
4	1437642	SHEPARD INVESTMENT GROUP LLC	252	1,759,231.44	98,082,566	136,250,812
5	1175003	SYMANTEC CORPORATION	3	1,579,787.43	87,644,726	87,644,726
6	1130492	NORTHWEST NATURAL GAS CO	94	1,371,081.40	95,204,300	95,204,300
7	1400194	VERIZON COMMUNICATIONS	51	1,323,686.74	83,286,000	83,286,000
8	1423392	CENTURYLINK	186	1,315,709.25	83,555,900	83,555,900
9	1138124	PEACEHEALTH	49	1,173,163.41	576,439,615	941,005,164
10	1253045	WEYERHAEUSER COMPANY	1465	1,147,745.26	128,186,696	229,873,277

The software application we use to process property tax information in Lane County, Ascend, assigns party numbers to each individual listed on an account. When new records are entered or current records are updated, the system checks for an exact match on the name. If an exact match is found, the same party number is assigned. If no exact match is found, a new party number is assigned.



Rank	Party Number	TaxPayer Name	# of Parcels	Tax Amount	Assessed Amt	Market Amt
1	1400229	IP EAT THREE LLC	23	5,331,878.91	228,476,859	229,937,529
2	1411830	COMCAST CORPORATION	8	3,223,396.82	176,044,000	233,642,897
3	1359672	VALLEY RIVER CENTER	13	1,977,308.75	113,970,174	134,717,434
4	1437642	SHEPARD INVESTMENT GROUP LLC	252	1,759,231.44	98,082,566	136,250,812
5	1175003	SYMANTEC CORPORATION	3	1,579,787.43	87,644,726	87,644,726
6	1130492	NORTHWEST NATURAL GAS CO	94	1,371,081.40	95,204,300	95,204,300
7	1400194	VERIZON COMMUNICATIONS	51	1,323,686.74	83,286,000	83,286,000
8	1423392	CENTURYLINK	181	1,315,525.87	83,536,700	83,536,700
9	1138124	PEACEHEALTH	49	1,173,163.41	576,439,615	941,005,164
10	1253045	WEYERHAEUSER COMPANY	1465	1,147,745.26	128,186,696	229,873,277

The software application we use to process property tax information in Lane County, Ascend, assigns party numbers to each individual listed on an account. When new records are entered or current records are updated, the system checks for an exact match on the name. If an exact match is found, the same party number is assigned. If no exact match is found, a new party number is assigned.



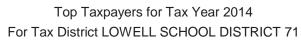
Rank	Party Number	TaxPayer Name	# of Parcels	Tax Amount	Assessed Amt	Market Amt
1	1364754	SEA PERCH RV RESORT LLC	41	10,062.19	1,298,638	1,368,114
2	1342565	NIAMY LLC	6	9,232.82	1,133,821	2,103,330
3	1453606	OREGON RANCH HOUSE INC	1	8,553.22	1,077,533	1,183,765
4	1360745	ESSOE GABOR & KELLEY	1	7,412.85	932,747	1,007,483
5	1101127	LAMPHEAR WILLIAM J & P J	1	6,001.82	763,929	780,368
6	1380579	BUCK DAVID F	1	5,982.59	751,157	939,755
7	1416620	RAVAN KIP D & TERRI L	1	5,950.26	747,053	972,578
8	1030269	CENTRAL LINCOLN PUD	2	5,401.86	705,000	705,000
9	1095591	KESEY JOE H & SUSAN L	1	5,285.66	677,671	683,062
10	1153414	ROSEBURG RESOURCES CO	4	5,009.75	636,054	1,064,120

The software application we use to process property tax information in Lane County, Ascend, assigns party numbers to each individual listed on an account. When new records are entered or current records are updated, the system checks for an exact match on the name. If an exact match is found, the same party number is assigned. If no exact match is found, a new party number is assigned.

#### Top Taxpayers for Tax Year 2014 For Tax District LINN-BENTON-LINCOLN ESD

Rank	Party Number	TaxPayer Name	# of Parcels	Tax Amount	Assessed Amt	Market Amt
1	1053068	EMERALD PUD	3	34,707.34	3,451,000	3,451,000
2	1123154	MONROE GOLF LLC	5	23,767.35	2,575,596	4,109,974
3	1076640	HAYWORTH FAMILY LTD PTRSHP	11	17,887.43	1,695,003	3,859,258
4	1130507	NORTHWEST PIPELINE CORP	1	17,319.84	1,736,500	1,736,500
5	1468905	VALLEY FRESH FOOD INC	2	12,460.76	1,219,703	1,506,225
6	1364754	SEA PERCH RV RESORT LLC	41	10,062.19	1,298,638	1,368,114
7	1342565	NIAMY LLC	6	9,232.82	1,133,821	2,103,330
8	1453606	OREGON RANCH HOUSE INC	1	8,553.22	1,077,533	1,183,765
9	1470637	MORTON JEFFREY	2	7,533.08	713,820	980,265
10	1360745	ESSOE GABOR & KELLEY	1	7,412.85	932,747	1,007,483

The software application we use to process property tax information in Lane County, Ascend, assigns party numbers to each individual listed on an account. When new records are entered or current records are updated, the system checks for an exact match on the name. If an exact match is found, the same party number is assigned. If no exact match is found, a new party number is assigned.



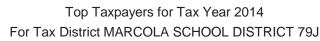
Rank	Party Number	TaxPayer Name	# of Parcels	Tax Amount	Assessed Amt	Market Amt
1	1253045	WEYERHAEUSER COMPANY	93	70,244.53	8,653,835	14,775,540
2	1182000	TU-MAC INC	1	29,205.58	2,426,660	2,426,660
3	1183127	UNION PACIFIC RAILROAD CO	2	25,550.84	3,170,000	5,421,909
4	1116544	MCDOUGAL NORMAN N	12	23,737.38	2,323,390	3,134,333
5	1429718	FALL CREEK STEWART FARM LLC	1	16,492.14	1,533,126	4,035,411
6	1108464	LOWELL INDUSTRIAL DEVELOPMENT	3	16,401.37	1,362,770	1,362,770
7	1244982	LEVEL 3 COMMUNICATIONS LLC	3	15,476.01	1,878,700	1,878,700
8	1317880	GEORGE WILLIAM D & RUTH M	6	9,760.88	755,573	1,045,542
9	1399994	HAYDEN LYNETTE A	2	9,619.31	960,282	1,071,408
10	1163571	SIMPSON KERNEY J	3	8,504.18	816,052	1,236,846

The software application we use to process property tax information in Lane County, Ascend, assigns party numbers to each individual listed on an account. When new records are entered or current records are updated, the system checks for an exact match on the name. If an exact match is found, the same party number is assigned. If no exact match is found, a new party number is assigned.

#### Top Taxpayers for Tax Year 2014 For Tax District MAPLETON SCHOOL DISTRICT 32

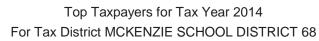
Rank	Party Number	TaxPayer Name	# of Parcels	Tax Amount	Assessed Amt	Market Amt
1	1387841	ROSBORO LLC	109	60,572.11	6,861,672	11,990,340
2	1030269	CENTRAL LINCOLN PUD	20	31,782.96	3,129,000	3,129,000
3	1042502	DAVIDSON INDUSTRIES INC	33	28,166.06	2,616,409	4,352,272
4	1440461	OXBOW TIMBER I LLC	32	17,121.82	1,983,742	3,362,474
5	1314712	PLUM CREEK TIMBERLANDS LP	26	15,471.26	1,747,167	2,906,829
6	1281847	DIVERSIFIED WOOD RESOURCES LLC	11	14,990.31	1,391,854	1,612,029
7	1444759	NEW GROWTH LLC	26	12,966.22	1,295,120	2,304,360
8	1411819	CHARTER COMMUNICATIONS	2	9,989.50	915,200	1,079,320
9	1423392	CENTURYLINK	12	9,022.15	854,600	854,600
10	1174913	SWISSHOME ENTERPRISES INC	5	8,908.50	762,714	1,020,786

The software application we use to process property tax information in Lane County, Ascend, assigns party numbers to each individual listed on an account. When new records are entered or current records are updated, the system checks for an exact match on the name. If an exact match is found, the same party number is assigned. If no exact match is found, a new party number is assigned.



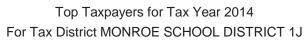
Rank	Party Number	TaxPayer Name	# of Parcels	Tax Amount	Assessed Amt	Market Amt
1	1253045	WEYERHAEUSER COMPANY	163	151,202.20	19,641,545	35,253,043
2	1053068	EMERALD PUD	3	34,387.91	3,806,000	3,806,000
3	1193650	WILLAMETTANS INC	3	10,461.87	1,119,152	2,350,009
4	1433952	CHEESMAN SHELLY K	2	7,175.62	483,018	654,394
5	1089293	JENSEN JERALD J & C D	2	6,927.79	705,669	1,203,337
6	1264831	RUTAN ROGER & KAREN	3	6,716.11	704,389	950,288
7	1385571	SELANDER RICHARD L & TONI M	1	6,347.44	677,629	701,991
8	1470593	CRANMER R LEE & LINDA S	1	6,176.56	306,605	328,380
9	1369240	SOUTH COUNTY INVESTMENTS LLC	12	5,925.55	715,616	827,200
10	1306226	MILLER JOSEPH F	2	5,750.20	625,163	692,131

The software application we use to process property tax information in Lane County, Ascend, assigns party numbers to each individual listed on an account. When new records are entered or current records are updated, the system checks for an exact match on the name. If an exact match is found, the same party number is assigned. If no exact match is found, a new party number is assigned.



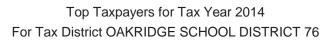
Rank	Party Number	TaxPayer Name	# of Parcels	Tax Amount	Assessed Amt	Market Amt
1	1253045	WEYERHAEUSER COMPANY	141	195,823.73	20,085,409	33,622,893
2	1180201	TOKATEE LAND CO LTD PTRSHP	1	31,993.68	3,290,075	6,109,086
3	1193369	WILEY MTN INC	4	27,168.71	2,399,557	3,992,818
4	1446827	INTERNATIONAL SPORTS TRAINING CENTER LLC	2	27,027.47	2,495,242	2,662,227
5	1153193	ROSBORO LUMBER CO	43	24,384.06	2,507,563	4,487,180
6	1401730	LOG CABIN LLC	17	20,488.63	1,781,344	2,060,996
7	1280702	SOLOMON KATHY D	4	17,562.52	1,601,599	2,345,790
8	1153204	ROSBORO LUMBER COMPANY LLC	17	17,343.59	1,783,531	2,989,411
9	1118921	MEEKER ROBERT J	2	14,655.49	1,253,521	1,716,000
10	1066117	GIUSTINA LAND & TIMBER CO	29	14,120.91	1,452,125	2,922,581

The software application we use to process property tax information in Lane County, Ascend, assigns party numbers to each individual listed on an account. When new records are entered or current records are updated, the system checks for an exact match on the name. If an exact match is found, the same party number is assigned. If no exact match is found, a new party number is assigned.



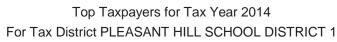
Rank	Party Number	TaxPayer Name	# of Parcels	Tax Amount	Assessed Amt	Market Amt
1	1123154	MONROE GOLF LLC	5	23,767.35	2,575,596	4,109,974
2	1458588	HARRIS MICHAEL A & CONNIE S	1	4,271.31	338,197	340,806
3	1101879	LANGENDOERFER ANGELA	1	3,580.00	390,242	414,543
4	1071229	HABBESTAD GEORGE D & J M	2	3,406.84	371,629	696,792
5	1448297	ANDERSEN ROBERT V & AMANDA LEBRUN	2	3,342.33	141,433	415,401
6	1045716	DETERING RONALD E	3	2,983.51	329,128	758,079
7	1204313	REED ROBERT DALE	1	2,940.20	313,944	332,274
8	1423180	BARNES ROBERT B & HELEN J	2	2,805.27	305,783	585,333
9	1172766	STRODA ROBT J & CAROL ANN	2	2,753.29	305,286	645,159
10	1319393	BORDEN ROBERT T JR	2	2,752.94	292,811	328,128

The software application we use to process property tax information in Lane County, Ascend, assigns party numbers to each individual listed on an account. When new records are entered or current records are updated, the system checks for an exact match on the name. If an exact match is found, the same party number is assigned. If no exact match is found, a new party number is assigned.



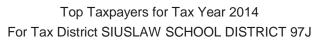
Rank	Party Number	TaxPayer Name	# of Parcels	Tax Amount	Assessed Amt	Market Amt
1	1183127	UNION PACIFIC RAILROAD CO	9	112,801.14	11,607,419	19,837,207
2	1160304	SENECA TIMBER COMPANY LIMITED PTRSHP	54	54,876.38	6,107,688	10,232,867
3	1259170	CASEY & CASEY LLC	60	36,988.89	2,245,450	2,246,574
4	1244982	LEVEL 3 COMMUNICATIONS LLC	3	34,007.10	3,706,400	3,706,400
5	1147129	RAY'S FOOD PLACE	6	27,997.78	1,702,474	2,253,058
6	1387378	LETAP LLC	3	22,764.53	1,370,781	1,787,875
7	1457198	ZAYO GROUP LLC	3	19,220.39	1,377,900	1,377,900
8	1181993	TTX COMPANY	3	17,481.93	2,028,300	2,028,300
9	1135140	OWEN WILLIAM W JR	12	16,969.14	1,164,045	1,252,720
10	1245880	LANE COUNTY	30	16,710.38	1,012,700	1,012,723

The software application we use to process property tax information in Lane County, Ascend, assigns party numbers to each individual listed on an account. When new records are entered or current records are updated, the system checks for an exact match on the name. If an exact match is found, the same party number is assigned. If no exact match is found, a new party number is assigned.



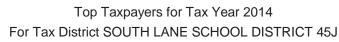
Rank	Party Number	TaxPayer Name	# of Parcels	Tax Amount	Assessed Amt	Market Amt
1	1053068	EMERALD PUD	8	112,031.77	11,010,000	11,010,000
2	1130492	NORTHWEST NATURAL GAS CO	3	30,952.49	3,136,000	3,136,000
3	1253045	WEYERHAEUSER COMPANY	43	25,815.77	2,768,271	4,766,736
4	1116556	MCDOUGAL RICHARD N	2	23,144.31	2,325,429	2,325,429
5	1066117	GIUSTINA LAND & TIMBER CO	37	22,858.33	2,435,760	4,726,073
6	1183127	UNION PACIFIC RAILROAD CO	4	22,639.36	2,421,357	4,317,327
7	1108033	LOST CREEK TIMBER	23	19,809.41	2,115,702	3,816,137
8	1395860	ZIEMSKI GLENN	2	18,710.29	1,884,822	1,898,707
9	1165643	SMITH I JAY JR TE	1	18,172.07	533,984	533,984
10	1418564	LIGHT BEARERS MINISTRY	2	16,611.72	2,280,331	2,280,331

The software application we use to process property tax information in Lane County, Ascend, assigns party numbers to each individual listed on an account. When new records are entered or current records are updated, the system checks for an exact match on the name. If an exact match is found, the same party number is assigned. If no exact match is found, a new party number is assigned.



Rank	Party Number	TaxPayer Name	# of Parcels	Tax Amount	Assessed Amt	Market Amt
1	1030269	CENTRAL LINCOLN PUD	29	260,160.52	22,532,000	22,532,000
2	1411819	CHARTER COMMUNICATIONS	4	135,067.94	9,992,900	11,784,901
3	1225849	FRED MEYER STORES INC	1	115,972.61	8,120,080	11,165,945
4	1395935	SPRUCE PARTNERS LLC	16	102,056.00	7,145,677	8,696,503
5	1416797	ON PAR PROPERTIES LLC	78	65,810.58	4,898,439	7,628,761
6	1408114	COLUMBIA STATE BANK	110	65,692.48	4,928,117	5,331,590
7	1155476	SAFEWAY INC STORE #363	1	65,233.99	4,567,503	7,765,493
8	1134039	OREGON PACIFIC BANKING CO	4	61,927.44	4,335,988	5,127,895
9	1159597	SEA LION CAVES	4	49,006.64	5,526,924	5,640,922
10	1399084	HANSON ROBERT J	8	44,285.45	3,101,970	4,399,541

The software application we use to process property tax information in Lane County, Ascend, assigns party numbers to each individual listed on an account. When new records are entered or current records are updated, the system checks for an exact match on the name. If an exact match is found, the same party number is assigned. If no exact match is found, a new party number is assigned.



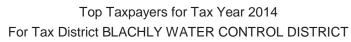
Rank	Party Number	TaxPayer Name	# of Parcels	Tax Amount	Assessed Amt	Market Amt
1	1253045	WEYERHAEUSER COMPANY	608	431,649.88	46,210,693	82,415,896
2	1404462	WEYERHAEUSER NR COMPANY	11	199,697.85	19,521,158	19,896,260
3	1236746	WAL-MART REAL ESTATE BUSINESS TRUST	1	168,284.02	9,340,550	15,293,912
4	1053068	EMERALD PUD	6	154,886.50	14,853,975	14,870,802
5	1135628	PACIFICORP (PP&L)	12	113,897.21	9,547,000	9,547,000
6	1271845	VILLAGE GREEN RESORT LLC	3	100,632.92	5,841,658	6,670,067
7	1130492	NORTHWEST NATURAL GAS CO	7	96,657.36	7,566,000	7,566,000
8	1155475	SAFEWAY INC STORE #1458	3	85,103.47	5,008,961	5,325,252
9	1410565	GREGORY A FALK LLC	1	76,371.15	4,238,956	6,926,286
10	1110613	MAGNOLIA GARDENS ASSISTED	1	69,637.14	3,865,187	4,439,733

The software application we use to process property tax information in Lane County, Ascend, assigns party numbers to each individual listed on an account. When new records are entered or current records are updated, the system checks for an exact match on the name. If an exact match is found, the same party number is assigned. If no exact match is found, a new party number is assigned.



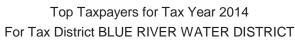
Rank	Party Number	TaxPayer Name	# of Parcels	Tax Amount	Assessed Amt	Market Amt
1	1400229	IP EAT THREE LLC	23	5,331,878.91	228,476,859	229,937,529
2	1063845	GATEWAY MALL PARTNERS	5	1,027,391.95	58,141,526	80,659,238
3	1411830	COMCAST CORPORATION	2	768,316.37	42,310,500	56,153,846
4	1437642	SHEPARD INVESTMENT GROUP LLC	145	520,163.61	28,909,543	38,259,328
5	1368105	ROSBORO LLC	3	507,599.35	29,090,455	29,090,455
6	1311822	MCKENZIE WILLAMETTE REGIONAL MEDICAL CTR	2	459,839.47	25,322,951	43,146,950
7	1096742	KINGSFORD MANUFACTURING CO	3	436,288.74	24,998,238	25,379,373
8	1390959	SWANSON GROUP MFG LLC	3	391,369.13	21,826,032	25,953,701
9	1296675	BRENTWOOD ESTATES LLC	6	384,979.01	21,205,167	32,148,404
10	1426805	MOMENTIVE SPECIALTY CHEMICALS INC	3	376,189.51	17,016,598	17,016,598

The software application we use to process property tax information in Lane County, Ascend, assigns party numbers to each individual listed on an account. When new records are entered or current records are updated, the system checks for an exact match on the name. If an exact match is found, the same party number is assigned. If no exact match is found, a new party number is assigned.



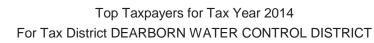
Rank	Party Number	TaxPayer Name	# of Parcels	Tax Amount	Assessed Amt	Market Amt
1	1425799	EAGLE COVE PROPERTIES LLC	5	3,681.67	372,863	477,653
2	1090371	JOHNSON DAVID ALAN & JANET M	1	3,492.58	335,821	335,821
3	1438651	CARLSON DAVID Q	1	3,225.53	284,320	347,379
4	1441006	CROY JEFFREY F	3	3,208.59	294,007	338,301
5	1368566	KLEMP JASON	5	3,139.28	268,133	413,989
6	1141439	PIONEER TELEPHONE COOP	2	2,982.76	286,800	286,800
7	1386233	HATCH DEBBIE LYNN & JEFFREY	4	2,933.14	279,822	296,117
8	1432352	OBERLANDER LAKE HOUSE LLC	1	2,930.55	281,781	281,781
9	1361296	KEYSTONE RANCH & DAIRY LLC	4	2,929.58	263,183	525,122
10	1093275	KAISER HEINZ W ESTATE OF	2	2,924.06	261,934	392,120

The software application we use to process property tax information in Lane County, Ascend, assigns party numbers to each individual listed on an account. When new records are entered or current records are updated, the system checks for an exact match on the name. If an exact match is found, the same party number is assigned. If no exact match is found, a new party number is assigned.



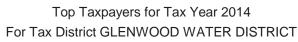
Rank	Party Number	TaxPayer Name	# of Parcels	Tax Amount	Assessed Amt	Market Amt
1	1423392	CENTURYLINK	2	7,157.45	604,800	604,800
2	1407899	EARTH QUEST PARTNERS LLC	1	6,897.62	557,690	872,365
3	1337789	BOYD CLAUDIA	2	6,543.05	518,309	704,384
4	1422609	COSGROVE SUSAN F	1	5,962.74	498,114	498,435
5	1367021	SPADYS ACRES LLC	5	5,434.13	437,049	608,081
6	1446302	ROBSON CLAYTON W	1	5,144.17	428,375	430,047
7	1317687	PARKER CHARLES W	1	4,497.99	358,317	406,020
8	1432146	FIRESTONE MERRICK B	3	4,364.62	367,578	405,052
9	1403532	DOROTHY L BEHM MARITAL TRUST	9	4,183.55	334,236	765,210
10	1416623	CASAD ANTHONY M & JUDITH M	2	4,181.67	352,449	375,967

The software application we use to process property tax information in Lane County, Ascend, assigns party numbers to each individual listed on an account. When new records are entered or current records are updated, the system checks for an exact match on the name. If an exact match is found, the same party number is assigned. If no exact match is found, a new party number is assigned.



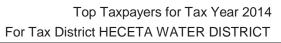
Rank	Party Number	TaxPayer Name	# of Parcels	Tax Amount	Assessed Amt	Market Amt
1	1462048	LORRAINE L STRAUCH REVOCABLE TRUST	4	8,861.61	769,100	882,893
2	1350090	SPENGLER MICHAEL & JENNIFER	1	5,269.86	227,999	287,220
3	1113257	MARX CRAIG	1	4,747.69	182,272	221,410
4	1460860	ORCUTT JEREMY	1	3,677.64	329,311	347,887
5	1262730	ROBERTS DARRELL O & JOYCE A	1	3,640.01	312,955	376,105
6	1222413	MOSELEY GERARD F	1	3,210.00	47,616	103,428
7	1463258	STANTON FAMILY CREDIT TRUST SHARE	1	2,935.23	251,237	288,719
8	1291974	FLAGG WILLIAM E & KIMBERLY R	2	2,486.91	212,375	268,545
9	1460863	PFLUM MARTIN J	2	1,757.11	155,085	230,045
10	1375858	BOE STEPHEN L & JERI J	1	1,609.56	140,950	171,961

The software application we use to process property tax information in Lane County, Ascend, assigns party numbers to each individual listed on an account. When new records are entered or current records are updated, the system checks for an exact match on the name. If an exact match is found, the same party number is assigned. If no exact match is found, a new party number is assigned.



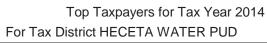
Rank	Party Number	TaxPayer Name	# of Parcels	Tax Amount	Assessed Amt	Market Amt
1	1126862	MYRMO & SONS INC	2	55,839.29	3,517,924	3,517,924
2	1193668	WILLAMETTE GRAYSTONE INC	7	49,813.28	3,066,941	3,838,467
3	1163994	WASTE CONNECTIONS INC	1	44,933.32	2,830,838	2,830,838
4	1401779	EUGENE MOBILE VILLAGE LLC	8	44,280.59	2,606,166	3,235,273
5	1164082	SIX SAC SELF-STORAGE CORP	4	43,985.21	2,533,404	3,704,413
6	1224152	ROTH & ROTH DBA	5	27,755.62	1,624,960	2,740,531
7	1273631	GREEN VALLEY ENDEAVORS LLC	14	27,475.66	1,585,834	3,928,895
8	1253438	KAROTKO LLC	5	24,085.18	1,387,227	2,777,738
9	1268449	RIVERSIDE MOBILE HOME COURT LLC	1	23,002.75	1,324,883	2,196,613
10	1375834	COCHRAN FAMILY INVESTMENTS LP	2	19,955.67	1,149,381	1,940,407

The software application we use to process property tax information in Lane County, Ascend, assigns party numbers to each individual listed on an account. When new records are entered or current records are updated, the system checks for an exact match on the name. If an exact match is found, the same party number is assigned. If no exact match is found, a new party number is assigned.



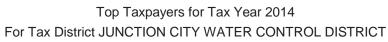
Rank	Party Number	TaxPayer Name	# of Parcels	Tax Amount	Assessed Amt	Market Amt
1	1030269	CENTRAL LINCOLN PUD	4	42,590.61	3,755,000	3,755,000
2	1000328	A & P DEVELOPMENT CORP	2	22,781.80	2,004,832	2,592,650
3	1077022	HECETA LAKE JOINT VENTURE	38	22,663.21	2,259,142	2,263,706
4	1076393	HAYES GARY W & MARIE L	3	11,386.92	998,823	1,491,076
5	1393270	MERCER LAKE RESORT LLC	1	10,929.19	958,743	1,338,063
6	1447063	MSM RHODODENDRON LLC	1	10,289.45	908,128	1,540,702
7	1226308	OLSON RICHARD A	8	10,234.50	942,107	1,022,902
8	1400194	VERIZON COMMUNICATIONS	1	10,096.97	931,000	931,000
9	1458893	CLEAR LAKE CABIN LLC	4	9,843.34	907,532	974,330
10	1293951	HODGES STARLY K	3	9,583.70	666,389	731,293

The software application we use to process property tax information in Lane County, Ascend, assigns party numbers to each individual listed on an account. When new records are entered or current records are updated, the system checks for an exact match on the name. If an exact match is found, the same party number is assigned. If no exact match is found, a new party number is assigned.



Rank	Party Number	TaxPayer Name	# of Parcels	Tax Amount	Assessed Amt	Market Amt
1	1030269	CENTRAL LINCOLN PUD	4	42,590.61	3,755,000	3,755,000
2	1000328	A & P DEVELOPMENT CORP	2	22,781.80	2,004,832	2,592,650
3	1077022	HECETA LAKE JOINT VENTURE	38	22,663.21	2,259,142	2,263,706
4	1076393	HAYES GARY W & MARIE L	3	11,386.92	998,823	1,491,076
5	1393270	MERCER LAKE RESORT LLC	1	10,929.19	958,743	1,338,063
6	1447063	MSM RHODODENDRON LLC	1	10,289.45	908,128	1,540,702
7	1226308	OLSON RICHARD A	8	10,234.50	942,107	1,022,902
8	1400194	VERIZON COMMUNICATIONS	1	10,096.97	931,000	931,000
9	1458893	CLEAR LAKE CABIN LLC	4	9,843.34	907,532	974,330
10	1293951	HODGES STARLY K	3	9,583.70	666,389	731,293

The software application we use to process property tax information in Lane County, Ascend, assigns party numbers to each individual listed on an account. When new records are entered or current records are updated, the system checks for an exact match on the name. If an exact match is found, the same party number is assigned. If no exact match is found, a new party number is assigned.



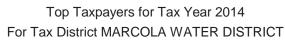
Rank	Party Number	TaxPayer Name	# of Parcels	Tax Amount	Assessed Amt	Market Amt
1	1160801	SFPP LP	22	347,289.87	31,121,938	31,745,147
2	1160295	SENECA SAWMILL CO	13	265,914.98	23,837,034	24,720,568
3	1465552	ATTUNE FOODS LLC	3	205,127.54	18,364,806	18,364,806
4	1382435	GEORGIA PACIFIC CHEMICALS LLC	2	179,412.06	16,062,531	16,062,531
5	1225856	AIRPORT INDUSTRIAL PROPERTIES LLC	6	162,516.83	13,130,019	13,578,697
6	1468574	JC-BIOMETHANE LLC	3	147,239.89	15,573,682	16,746,607
7	1433725	NORTHWEST HARDWOODS INC	8	118,662.48	10,572,959	11,020,401
8	1053068	EMERALD PUD	11	113,526.64	11,565,000	11,565,000
9	1402532	PETERSON PACIFIC CORP	3	104,972.21	9,319,022	10,306,389
10	1427234	STATES INDUSTRIES LLC	8	102,823.73	9,196,620	9,774,994

The software application we use to process property tax information in Lane County, Ascend, assigns party numbers to each individual listed on an account. When new records are entered or current records are updated, the system checks for an exact match on the name. If an exact match is found, the same party number is assigned. If no exact match is found, a new party number is assigned.



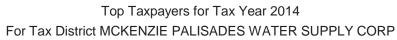
Rank	Party Number	TaxPayer Name	# of Parcels	Tax Amount	Assessed Amt	Market Amt
1	1030269	CENTRAL LINCOLN PUD	5	11,128.99	1,058,000	1,058,000
2	1042502	DAVIDSON INDUSTRIES INC	6	9,835.52	910,765	934,708
3	1423392	CENTURYLINK	4	8,221.49	773,000	773,000
4	1411819	CHARTER COMMUNICATIONS	1	4,994.75	457,600	539,660
5	1360066	SCHMIDT MARK	1	3,959.31	356,488	372,400
6	1458667	HILE ROBERT DAVID	1	3,875.86	362,317	362,317
7	1013247	BECK DONALD G & DEBRA K	3	3,670.08	344,202	401,628
8	1260045	SWEDBERG RANDALL W & CHERYL M	2	3,541.42	314,321	482,828
9	1060527	FOX PAULINE N TE	4	3,335.49	329,566	385,046
10	1469769	REED ZENO	2	3,273.80	318,277	469,615

The software application we use to process property tax information in Lane County, Ascend, assigns party numbers to each individual listed on an account. When new records are entered or current records are updated, the system checks for an exact match on the name. If an exact match is found, the same party number is assigned. If no exact match is found, a new party number is assigned.



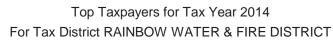
Rank	Party Number	TaxPayer Name	# of Parcels	Tax Amount	Assessed Amt	Market Amt
1	1338357	GREEN FRIEDA G	10	6,603.55	611,625	936,901
2	1369240	SOUTH COUNTY INVESTMENTS LLC	11	5,921.01	715,117	826,701
3	1397568	PROPP GLORIA ABBOTT	7	4,706.24	489,324	522,667
4	1423392	CENTURYLINK	4	4,564.18	477,700	477,700
5	1128513	NEU CHERYL	4	4,278.47	428,934	506,916
6	1053068	EMERALD PUD	2	3,486.63	366,000	366,000
7	1466922	JOHN & GRACE LEOPARD TRUST	3	3,444.04	348,823	386,541
8	1301692	PJ3 LLC	1	3,426.29	342,482	402,206
9	1162130	SHIELDS LELAND L & DELLA R	2	3,099.79	282,225	429,600
10	1385075	SYBRANT SHANNON & ALENE	1	2,831.65	283,043	337,791

The software application we use to process property tax information in Lane County, Ascend, assigns party numbers to each individual listed on an account. When new records are entered or current records are updated, the system checks for an exact match on the name. If an exact match is found, the same party number is assigned. If no exact match is found, a new party number is assigned.



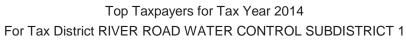
Rank	Party Number	TaxPayer Name	# of Parcels	Tax Amount	Assessed Amt	Market Amt
1	1068141	GRAFTON ROBERT D SR	1	5,153.43	426,716	442,914
2	1209107	CALAVAN JEFFREY E & JOANN S	1	4,963.75	400,215	440,658
3	1153517	ROSES CARMA	1	4,632.16	372,250	412,672
4	1248487	WOODS KENNETH & SHARON	1	4,383.44	378,178	409,665
5	1016695	BIRSKOVICH STEPHEN F TE	1	4,228.78	342,914	370,814
6	1293764	BENNETT JOHN R & GEIDER LUELLA R	1	4,021.73	328,971	348,176
7	1423186	SHERMAN DANIEL & USHA	1	3,876.75	310,663	349,025
8	1470745	SIMRELL ROBERT DALE & VICKI KATHRYN	1	3,856.55	312,500	337,315
9	1463000	CAROLYN NIELSON LIVING TRUST	2	3,758.72	302,270	331,525
10	1424441	THOMSON ROBERT PETER	1	3,749.09	300,255	364,751

The software application we use to process property tax information in Lane County, Ascend, assigns party numbers to each individual listed on an account. When new records are entered or current records are updated, the system checks for an exact match on the name. If an exact match is found, the same party number is assigned. If no exact match is found, a new party number is assigned.



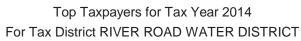
Rank	Party Number	TaxPayer Name	# of Parcels	Tax Amount	Assessed Amt	Market Amt
1	1130492	NORTHWEST NATURAL GAS CO	4	43,580.39	3,410,000	3,410,000
2	1430648	KOENIG THOMAS W	18	36,060.85	2,460,489	3,096,313
3	1413559	BRASHNYK GREGORY JR	4	11,229.30	876,035	1,003,452
4	1044085	DEAN JOHN J & SANDRA G	2	8,357.13	570,219	692,762
5	1022460	BRONDEL DIANNE K	3	7,873.02	537,187	637,189
6	1395017	PHILPOTT JEFFREY L	3	7,848.33	535,588	652,746
7	1433588	JOHNSON SHANE CURTIS	2	7,576.72	581,386	683,522
8	1157268	SCHACHNER LINDA L	1	6,873.46	477,626	498,486
9	1020824	BRANCH JAMES A & VIRGINIA L	1	6,795.80	553,138	711,810
10	1334745	BEDORTHA PAUL M & LISA M	1	6,372.03	539,891	539,891

The software application we use to process property tax information in Lane County, Ascend, assigns party numbers to each individual listed on an account. When new records are entered or current records are updated, the system checks for an exact match on the name. If an exact match is found, the same party number is assigned. If no exact match is found, a new party number is assigned.



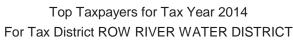
Rank	Party Number	TaxPayer Name	# of Parcels	Tax Amount	Assessed Amt	Market Amt
1	1411830	COMCAST CORPORATION	1	32,687.44	3,331,000	4,420,852
2	1053068	EMERALD PUD	5	26,680.07	2,870,000	2,870,000
3	1460728	HENDERSON RANDY R	2	11,472.07	1,169,056	2,007,448
4	1108622	LPF LAND CO LLC	5	8,163.13	849,043	1,897,637
5	1021721	BRICE BROS	7	6,379.12	650,265	1,890,859
6	1292209	AVAKIAN QUARREN	1	5,051.78	530,596	680,379
7	1400194	VERIZON COMMUNICATIONS	1	4,799.31	510,000	510,000
8	1433372	WOBBE CHARLES G & TAMERA S	1	4,676.82	491,760	501,591
9	1435450	COWGILL MALON L & LOLA	1	4,632.47	480,609	744,295
10	1097721	KLOSTER WILLIAM C & MARIAN	4	4,606.62	469,436	1,210,505

The software application we use to process property tax information in Lane County, Ascend, assigns party numbers to each individual listed on an account. When new records are entered or current records are updated, the system checks for an exact match on the name. If an exact match is found, the same party number is assigned. If no exact match is found, a new party number is assigned.



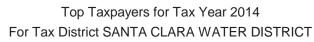
Rank	Party Number	TaxPayer Name	# of Parcels	Tax Amount	Assessed Amt	Market Amt
1	1423392	CENTURYLINK	3	82,684.01	5,670,200	5,670,200
2	1130492	NORTHWEST NATURAL GAS CO	3	63,189.92	4,333,000	4,333,000
3	1379248	GREYSTONE PROPERTIES LLC	9	43,815.99	2,628,054	4,049,653
4	1437642	SHEPARD INVESTMENT GROUP LLC	10	25,939.95	1,704,285	1,922,032
5	1150852	RIVER ROAD PROPERTIES LLC	1	17,745.29	1,064,351	1,893,340
6	1182501	TUSKI BRIAN J	6	16,440.41	1,057,568	1,367,123
7	1108900	LUJAN MARIA A & MELCHOR	4	12,647.16	758,569	1,360,089
8	1320108	KOURT LLC	5	11,966.03	792,130	875,220
9	1074036	HARDWICK CLAUDIA	5	11,938.83	800,091	866,900
10	1048527	DOWNS SUSAN LOUISE	1	9,863.18	244,348	397,224

The software application we use to process property tax information in Lane County, Ascend, assigns party numbers to each individual listed on an account. When new records are entered or current records are updated, the system checks for an exact match on the name. If an exact match is found, the same party number is assigned. If no exact match is found, a new party number is assigned.



Rank	Party Number	TaxPayer Name	# of Parcels	Tax Amount	Assessed Amt	Market Amt
1	1364498	CARTER KELLY J FIX	1	4,787.76	507,455	714,531
2	1058105	GROVE CHRISTIAN SERVICE CORP	1	4,045.38	496,045	1,285,028
3	1305642	BAUMAN VALERIE L	2	3,951.53	429,185	445,862
4	1312073	EDMUNDS LEANNA	2	3,463.85	373,930	420,747
5	1160786	SEYMOUR JOHN F & SHERRIE L	1	3,379.31	356,078	451,707
6	1112769	MARTIN GARY A & CAROLE L	3	3,342.29	353,394	616,896
7	1185022	VELTIN RUTH E TE	1	3,338.83	374,537	376,700
8	1115167	MCCAMMON WILLIAMS MANON	1	3,150.09	354,105	354,105
9	1462806	BORCHERS THOMAS R & LORILEE I	1	3,072.07	345,148	345,148
10	1284188	DUNIVIN LEONARD J	1	2,866.41	321,532	321,532

The software application we use to process property tax information in Lane County, Ascend, assigns party numbers to each individual listed on an account. When new records are entered or current records are updated, the system checks for an exact match on the name. If an exact match is found, the same party number is assigned. If no exact match is found, a new party number is assigned.



Rank	Party Number	TaxPayer Name	# of Parcels	Tax Amount	Assessed Amt	Market Amt
1	1130492	NORTHWEST NATURAL GAS CO	11	65,216.85	6,402,900	6,402,900
2	1366147	CEDAR TREE MANAGEMENT COMPANY	2	19,788.97	1,991,433	2,516,116
3	1251315	ATKINS DALE E TE	1	12,714.56	1,069,043	1,637,909
4	1031930	CHITTIM BRIAN J	4	8,980.06	756,474	830,630
5	1423392	CENTURYLINK	6	8,283.21	836,100	836,100
6	1067786	GOSS DARLENE L	1	8,063.09	677,947	1,191,891
7	1466347	SAI GOLDEN FOOD & GAS LLC	1	7,992.98	672,052	1,201,353
8	1154699	RUSH JANICE M	4	7,777.54	690,364	917,096
9	1150513	RILEY MARY ELLEN	5	7,110.67	656,697	802,914
10	1464594	OGREN LIVING TRUST	3	7,084.68	622,567	1,160,747

The software application we use to process property tax information in Lane County, Ascend, assigns party numbers to each individual listed on an account. When new records are entered or current records are updated, the system checks for an exact match on the name. If an exact match is found, the same party number is assigned. If no exact match is found, a new party number is assigned.



Rank	Party Number	TaxPayer Name	# of Parcels	Tax Amount	Assessed Amt	Market Amt
1	1375261	COSTAR GARRISON III & JANICE B	1	6,723.41	539,039	550,450
2	1407002	HULL GORDON	1	6,195.04	481,532	530,051
3	1164467	SLATE JAMES L & VIRGINIA C	1	5,111.31	400,285	429,061
4	1259552	MILLIMAN JOANN TE	1	4,880.62	393,196	393,196
5	1350422	NESBERG ROSIL A & EILEEN J	2	4,868.56	388,930	410,212
6	1327527	GASEN RICHARD C	1	4,810.52	380,777	397,167
7	1154109	ROWE TAMMY K	1	4,805.62	392,482	392,482
8	1289514	BASKERVILLE MARK J & JENNIFER	2	4,613.99	370,018	459,878
9	1127379	NAUTA GARY L & CHARLENE A	1	4,519.10	351,633	381,110
10	1081205	HOFF DENNIS D & CONNIE J	1	4,279.84	331,057	367,541

The software application we use to process property tax information in Lane County, Ascend, assigns party numbers to each individual listed on an account. When new records are entered or current records are updated, the system checks for an exact match on the name. If an exact match is found, the same party number is assigned. If no exact match is found, a new party number is assigned.